

FEMA

Daily Operations Briefing Monday, October 12, 2020

8:30 a.m. ET

National Current Operations and Monitoring FEMA

Significant Incidents or Threats:

- Tropical Cyclone Delta Impacts and Stabilization
- COVID-19
- Wildfires Western U.S.

Tropical Activity:

- Atlantic:
 - Disturbance 1: Low (30%)
- Eastern Pacific:
 - Disturbance 1: High (70%)
- Central Pacific: No new tropical cyclones expected during the next five days
- Western Pacific: No activity affecting U.S. interests

Declaration Activity: None

Tropical Cyclone Delta











Situation: TC Delta has dissipated. FEMA Regions and their state/local partners have no reported unmet needs or shortfalls, and they are effectively managing recovery efforts through the operational Joint Field Offices. Lifelines are reported as green/stable except for health and medical (yellow for COVID), and energy (yellow for power outages)

Lifeline Impacts: (FEMA NRCC SLB, as of 12:00 p.m. ET, Oct 11)

Safety and Security

Mandatory / voluntary evacuations in effect for 23 parishes

Food, Water, Shelter

- 98 drinking water systems serving a population of 63.5k are non-operational; 32 systems under boil water advisories. No reported unmet needs.
- 7 (+2) congregate shelters / 820 (+41) occupants (ARC Midnight Shelter Count. Oct 12)

Health and Medical

31 (+1) medical facilities evacuated/sheltering in place: 79 (+25) on generator power. No reported unmet needs.

Energy: (Eagle-I as of 8:00 a.m. ET, Oct 11)

192k (-106k) (8.9%) customers without power; restoration ongoing.

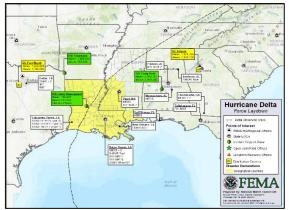
Communications

- 3 (-18) of 141 LWIN sites throughout LA are out of service; no significant impact
- 3 911 Dispatch Centers being rerouted; no significant impact

Transportation

Port status: Lake Charles, Iberia, Vermillion Bay closed; Morgan City & Port Fourchon open w/restrictions. All others open.





State/Local Response:

Region VI:

LA EOC at Partial Activation (TC Delta & COVID-19); Governor declared State of Emergency; EM approved; National Guard activated

FEMA/Federal Response:

- NRCC at Level III (days) (COVID); NWC at Monitoring
- US&R:
 - White IST deployed to Baton Rouge, LA
 - TN-TF1. OH-TF1 & FL-TF2 operational in Calcasieu and Lake Charles, LA
- MERS assets deployed in support of IMATs & US&R
- Logistics team deployed to Camp Beauregard, LA
- Region VI
 - Region VI RWC at Monitoring; RRCC Level III, dayshift (COVID-19)
 - IA: 0
 - N-IMAT Red deployed to Baton Rouge
 - Region VI IMAT-1 and IMAT-2 deployed to Baton Rouge, LA
 - LNO deployed to New Orleans, LA

COVID-19 Update



<u>Situation:</u> Upward trajectory in COVID-19 case count continues across 27 states/territories, with 13 jurisdictions in a plateau status, and 16 jurisdictions on a downward trajectory; 1,231 FEMA employees deployed. (COVID-19 SLB, as of Oct 9)

Nationwide Testing: 123,094,477 cumulative (COVID-19 SLB, as of Oct 9)

COVID-19 positive cases continue to increase globally

COVID-19 Confirmed Cases:

United States: 7,694,865 (+53,363)Worldwide: 37,109,851 (+347,526)

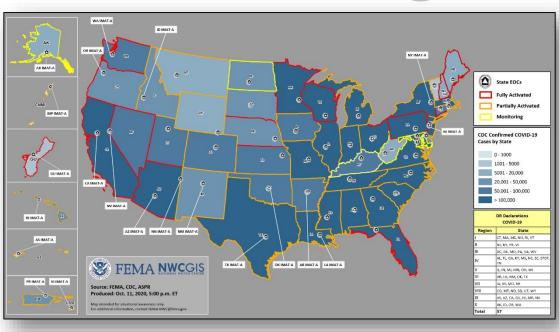
COVID-19 Associated Deaths:

United States: 213,614 (+577)Worldwide: 1,070,355 (+5,497)

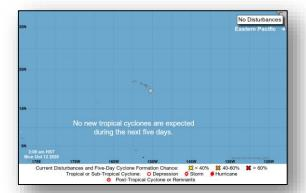
(COVID-19 Response Update, as of Oct 11)

Response:

- NRCC conducting COVID response operations
- Regions I, II, III, V, VI, & X RRCCs at Level III
- Regions IV, VII, VIII, & IX RRCCs are rostered
- Regions VII, VIII, & IX COVID-19 working from the Virtual JFO
- · NWC, all RWCs, and MOCs are monitoring



Tropical Outlook



Central Pacific

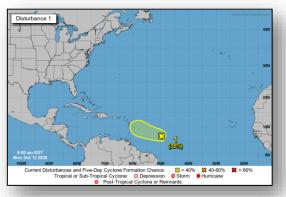


Eastern Pacific

Disturbance 1 (as of 8:00 a.m. ET)

- Remnants of Norbert are a few hundred miles SW of the southwestern coast of Mexico
- Moving slowly WNW or NW
- A tropical depression is likely to form in a few days
- 48-hour formation chance: Medium (60%)
- 5-days formation chance: High (70%)





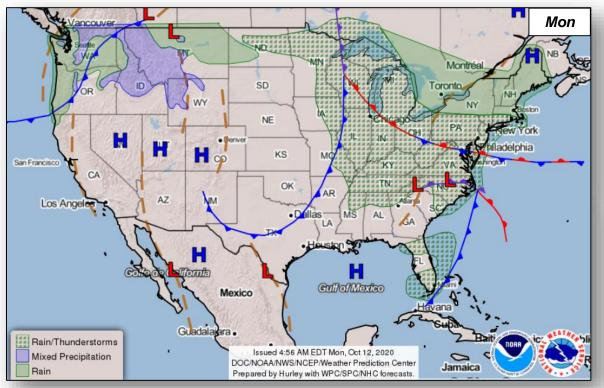
Atlantic

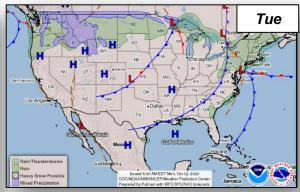
Disturbance 1 (as of 8:00 a.m. ET)

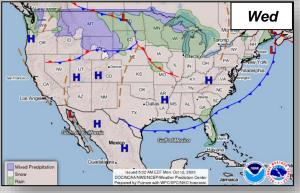
- 750 miles east of the Windward Islands
- Moving westward at 15 mph
- Slowl development possible during the next day or so
- 48-hour formation chance: Low (30%)
- 5-days formation chance: Low (30%)

National Weather Forecast



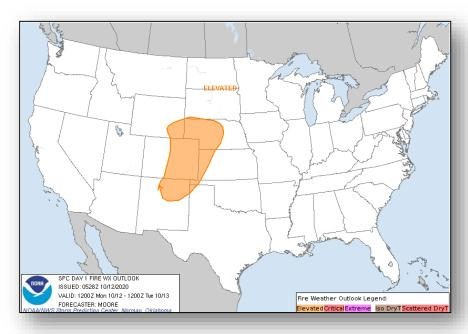


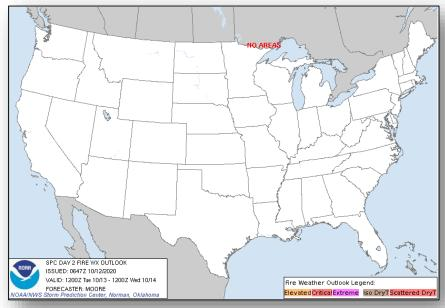




Fire Weather Outlook





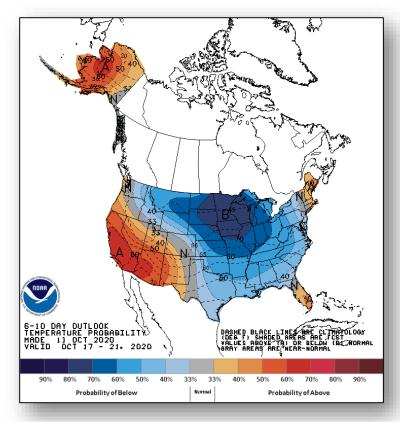


Today

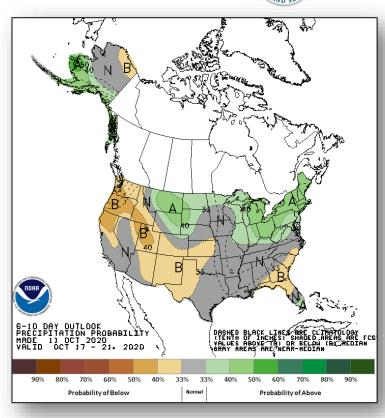
Tomorrow

Long Range Outlooks – Oct 17-21





6-10 Day Temperature Probability




6-10 Day Precipitation Probability


Space Weather



	Space Weather Activity	Geomagnetic Storms	Solar Radiation	Radio Blackouts	
Past 24 Hours	None	None	None	None	
Next 24 Hours	None	None	None	None	

For further information on NOAA Space Weather Scales refer to: http://www.swpc.noaa.gov/noaa-scales-explanation
For further information on Sunspot Activity refer to: https://www.swpc.noaa.gov/phenomena/sunspotssolar-cycle





Wildfire Summary



Fire Name	EMAC #	Acres	Percent	Evenuations	Struct	Fatalities /			
(County, ST)	ST) FMAG # Burned Contained Evacuations Threatened		Threatened	Damaged	Destroyed	Injuries			
Colorado (1)									
Cameron Peak	5349-FM-CO	134,559	47% (+3)	M: 6,345 (-1,400)	H: 3,581	H: 0	H: 28	0./05	
(Larimer, CO)				V: 0	O: 0	O: 0	O: 29	0 / 25	
			Wy	oming (1)					
Mullen	5375-FM-WY	175,535	27% (+2)	M: 1,440	H: 300	H: 0	H: 32	0/2	
(Carbon and Albany, WY)	3373-1 101-00 1	(+623)	21 /0 (+2)	V: 0	O: 0	O: 0	O: 33	072	
			Cal	ifornia (4)					
Creek		333,427 (-453)	54% (+5)	M: 300	H: 119	H: 44	H: 567		
(Fresno and Madera, CA) - 5	5348-FM-CA			V: 0	O: 0	O: 27	O: 289	0 / 42 (+2)	
SQF Complex	5373-FM-CA	167,388 (-458)	70% (+5)	M: 260	H: 0 H: 10		H: 173	0 / 17	
(Tulare, CA) – FINAL	53/3-FIVI-CA			V: 0	O: 0	O: 2	O: 55	0 / 17	
Bobcat	5374-FM-CA 115,796 (NC)	115,796	' 1 42% (NC)	M: 4,000	H: 6,076	H: 28	H: 87	0/6	
(Los Angeles, CA)		(NC)		V: 0	O: 159	O: 19	O: 84		
Glass	5376-FM-CA	67,484	92% (+6)	M: 0 (-1536)	H: 1,085 (-949)	H: 162	H: 653		
(Napa and Sonoma, CA) - FINAL				V: 1,536	O: 132 (-394)	O: 115	O: 867	0/0	

Joint Preliminary Damage Assessments



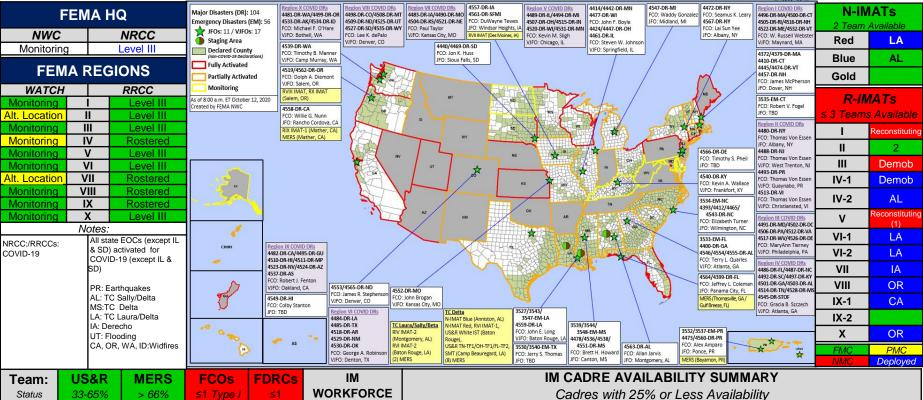
Region	State / Location	Event -	IA	Number o	- Start – End	
			PA	Requested	Complete	Start - Lilu
	MD	Tropical Storm Isaias		0	0	N/A
l III	MD MD	Aug 4-5	PA	21	2	8/21 – TBD
""	PA	Tropical Storm Isaias		9	9	8/26 – 10/5
		Aug 4-5	PA	11	0	9/16 – TBD
		Hurricane Laura Aug 23 and continuing	IA	8	0	9/15 – TBD
VI	TV		PA	10	0	9/2 – TBD
	TX	Hurricane Hanna Jul 25 and continuing	IA	6	6	7/29 – 8/20
			PA	6	0	7/29 – TBD

Declaration Requests in Process – 13



State / Tribe / Territory – Incident Description	Туре	IA	РА	НМ	Requested
Poarch Band of Creek Indians – COVID-19 Pandemic	DR	Χ	Х		5/15
MD – Tropical Storm Isaias	DR		Х	Х	9/3
WA – Wildfires and Straight-Line Winds	DR	Х	Х	Х	9/16
NC – Hurricane Isaias	DR		Х	Х	9/23
NJ – Tropical Storm Isaias	DR		Х	Х	9/28
CA – Wildfires	DR	Х	Х	Х	9/28
CT – Tropical Storm Isaias	DR		Х	Х	9/30
TX - Hurricane Hanna	DR		Х	Х	9/30
TX – Hurricane Laura	DR	Х	Х	Х	9/30
PA – Tropical Storm Isaias	DR	Х	Х	Х	10/5
MS – Tropical Storm Cristobal (Appeal)	DR		Х		10/1
AL – Hurricane Delta	EM		Х		10/6
UT – Severe Storm and Straight-line Winds	DR		Х	Х	10/7

FEMA Common Operating Picture



WORKFORCE 33-65% ≤1 Type Status > 66% 28 36 48 10 13,957 Assigned: 2(-1)0 0 0 3.218 Unavailable 8 (-2) 45 9 Deployed: 6.718 Available: 20 (+1) 28 (+2 3

CVR 17% (14/81); EA 17% (79/467); EHP 23% (156/665); FL 13% (21/156); HM 22% (272/1,236); LOG 20% (273/1,333); OPS 8% (26/328); PA 17% (521/3,137); PLAN 25% (115/452); SAF 15% (8/55)

FEMA



FEMA's mission is helping people before, during, and after disasters.

Click <u>here</u> to subscribe to this briefing FEMA.GOV