# FEMA National Watch Center Daily Operations Briefing

# Tuesday, August 24, 2021 8:30 a.m. ET



# **National Current Ops / Monitoring**

<ul> <li>New Significant Incidents / Ongoing Ops</li> <li>Flooding – Tennessee</li> <li>Wildfire Activity – Western U.S.</li> <li>Post-Tropical Cyclone Henri Response – FINAL</li> </ul>	<ul> <li>Hazard Monitoring</li> <li>Heavy rain and flash flooding possible - Mid-Atlantic</li> <li>Tropical Activity <ul> <li>Atlantic:</li> <li>Disturbance 1: Medium (60%)</li> <li>Disturbance 2: Medium (60%)</li> <li>Disturbance 3: Low (30%)</li> </ul> </li> <li>Eastern Pacific: <ul> <li>Tropical Storm Marty</li> <li>Disturbance 1: High (90%)</li> </ul> </li> </ul>
<ul> <li>Disaster Declaration Activity</li> <li>Major Disaster Declaration Approval: TN</li> <li>Expedited Major Disaster Declaration Request: CA</li> </ul>	Event Monitoring None



# **Flooding Impacts – Tennessee**

<u>Situation:</u> Heavy rain caused catastrophic flooding and flash flooding across Tennessee beginning August 21 and continuing. The most impacted areas are in Middle Tennessee in the counties of Dickson, Hickman, Houston, and Humphreys; the city of Waverly (pop 4k) is the most impacted.

Impacts: (Region IV Advisory Message, Update 4, Aug 23, 2:29 p.m. ET)

#### Safety & Security

- 30-40 people missing (open-source media)
- Damage assessments ongoing in Hickman and Houston counties

#### Food, Water & Shelter

- 4 Red Cross shelters open with 93 (+4) occupants
- 2 water treatment plants damaged in Humphrey County
- Waverly (Humphreys County) water treatment plant shut down due to flooding; all operations being run through the Duck River Surface Water Plant
- Boil Water Notice for Waverly remains in effect; waterline break repairs continue

#### Health & Medical

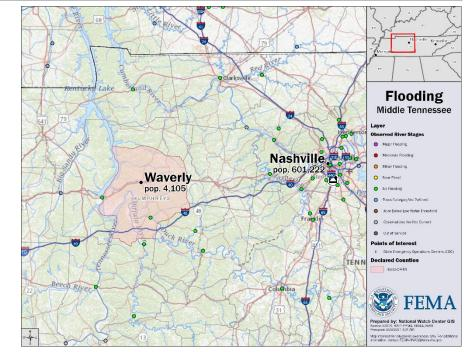
- Three Rivers Hospital without water; National Guard assisting
- Waverly (Humphrey County) requested medics and providers for hospital; staff can't get to hospital
- Fatalities: 17 (+1) confirmed in Humphreys County (RIV Verbal Report Flooding, Aug 24, 5:30 a.m. ET); media reports 21 unconfirmed fatalities

#### Energy

- 2,500 (+927) customers without power statewide
- Power crews are working on locations they can reach but need to wait for waters to recede for other locations

#### **Communications**

- Communication services are gradually being restored
- Request for backup 911 to Humphreys County EMS; Houston County 911 center is still not fully operational <u>Transportation</u>
- 3 bridges washed away in Dickson County; CSX railroad traffic shut down between Dickson and Waverly



8

62

((A))

#### State/Local Response:

- TN EOC at Partial Activation (COVID)
- The President approved Major Disaster Declaration; FEMA-4609-DR-TN
- Joint preliminary damage assessments ongoing in 4 counties
- TN NG supporting air operations across TN (TEMA SITREP 1, Aug 21, 8:00 p.m. ET)

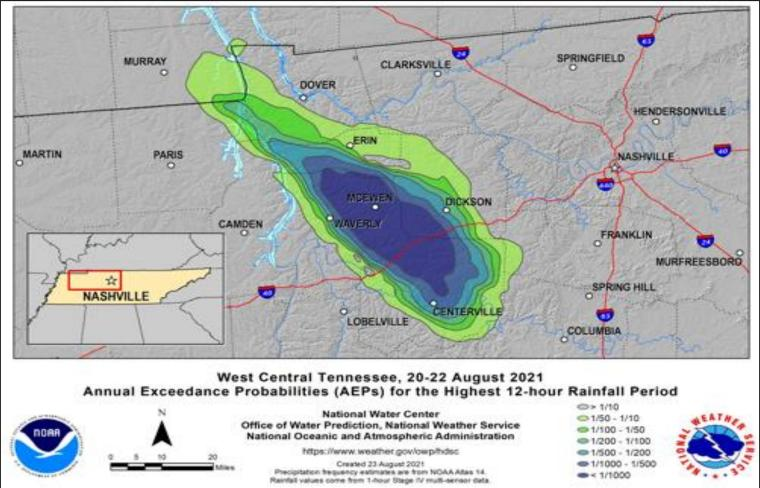
#### Federal Response:

- Region IV RWC continues to monitor; RRCC is rostered
- NWC at Monitoring; NRCC resumed Level III, day shift (COVID)
- Region IV IMAT-2 deployed to Waverly, TN; ETA 1:00 p.m. ET today
- MEOV and EOV (Green Hornet) will arrive in Waverly on Aug 24
- FEMA CORP Teams deploying to Waverly Aug 24



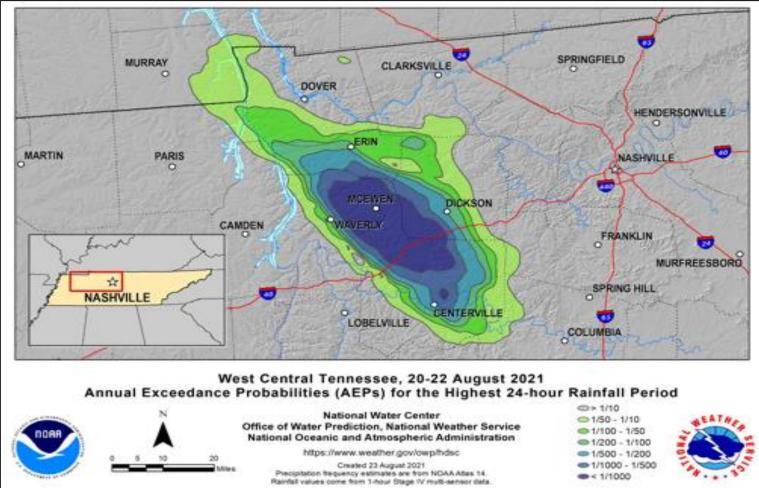


### **Tennessee Flooding – Annual Exceedance Probability**



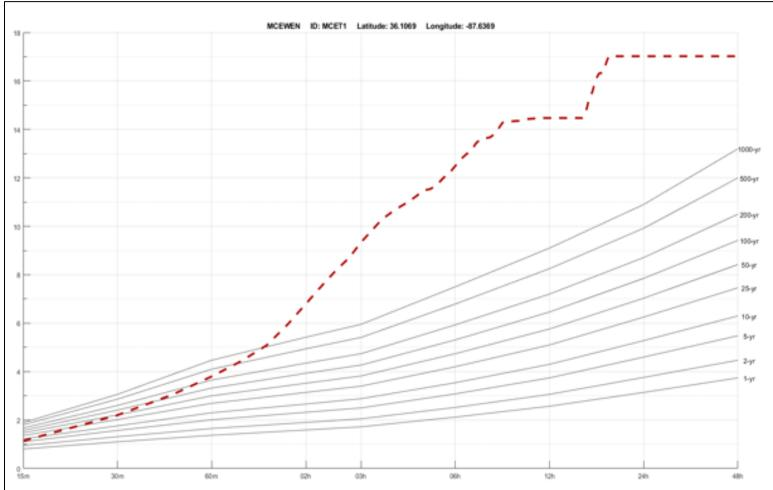


### **Tennessee Flooding – Annual Exceedance Probability**





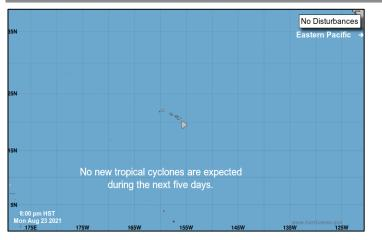
### **Tennessee Flooding – Annual Exceedance Probability**



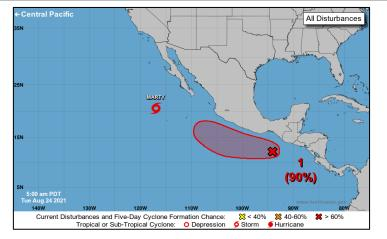


# **Tropical Outlook – Five Day**

### **Central Pacific**



### **Eastern Pacific**



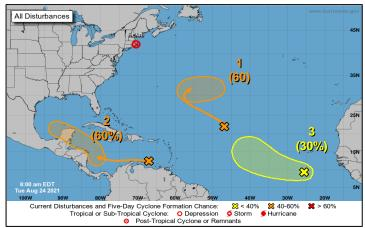
#### Tropical Storm Marty (Advisory #5 as of 2:00 a.m. ET)

- 480 miles WSW of the southern tip of Baja California
- Moving W at 13 mph
- Weakening is forecast to begin today; forecast to be a tropical depression by early Wednesday

#### Disturbance 1 (as of 8:00 a.m. ET)

- 200 miles offshore of Guatemala and southern Mexico
- Tropical depression likely to form by next week
- Formation chance: 48 hours: High (70%); 5 days: High (90%)

### **Atlantic**



#### Disturbance 1 (as of 8:00 a.m. ET)

- 900 miles ENE of the Cabo Verde Islands
- Little development during the next couple of days
- Formation chance 48 hours: Low (20%); 5 days: Med (60%)

#### Disturbance 2 (as of 8:00 a.m. ET)

- Over the eastern Caribbean Sea
- Formation chance: 48 hours: Low (near 0%); 5 days: Med (60%)

#### Disturbance 3 (as of 8:00 a.m. ET)

- 400 miles SSW of the Cabo Verde Islands
- Formation chance 48 hours: Low (20%); 5 days: Low (30%)



### Post-Tropical Cyclone Henri – Region I Response - FINAL

<u>Situation</u>: Remnant moisture from Henri is expected to produce additional rainfall of 1 to locally 2 inches in New Jersey, eastern Pennsylvania, and southern New York. By this afternoon, all associated hazards with Henri will exit into the northwest Atlantic Ocean with mostly dry conditions.

#### Impacts:

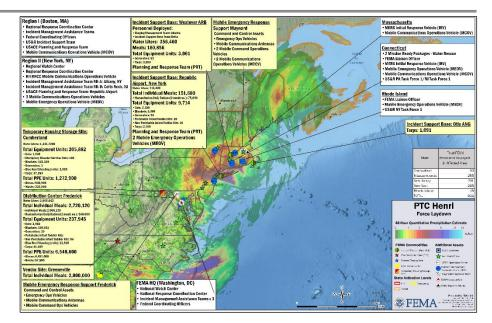
All Lifelines for affected states are stable (FEMA Senior Leadership Briefing (SLB) for further information)

#### State / Local Response:

- CT EOC at Full Activation; MA, RI at Partial Activation (COVID-19); NH, VT & ME EOCs returned to Monitoring
- Mashpee Wampanoag Tribe at Full Activation; Mashantucket Pequot Tribe at Partial Activation
- RI and CT Governors declared States of Emergency
- Shelters: CT: 2 (-5) open with 10 (-20) occupants

#### FEMA Response:

- Region I RRCC at Level III (Henri Response day shift only) with all ESFs and DCO
   IMATs demobilized from RI, MA & CT; 2 (-5) LNOs deployed to CT & RI
- USACE Type 4 Temporary Power Planning and Response Teams (PRT) staged at Westover, MA and Republic Airport, NY
  - All major electrical providers mobilizing restoration resources from southern states
  - Hospitals have capacity to handle potential uptick in trauma patients
- US&R
  - White Incident Support Team (IST) with Liaison (LNO) deployed to Region I RRCC (MA)
  - 0 2 Mission Ready Packages-Water Rescue (MRP-WR) (PA-TF1 and NJ-TF1 staged at CT State Fire Academy)
- Emergency Declaration FEMA-3563-EM-RI approved 8/21; FEMA-3564-EM-CT, FEMA-3567-EM-VT, and FEMA-3566-EM-MWTM (Mashpee Wampanoag Tribe of MA) approved 8/22
- MERS assets deployed to RI, CT, and MA



62

Logistics:

- Staging Management Team (SMT) Atlanta deployed to Westover Air Reserve Base, MA
- Incident Support Base (ISB) teams deployed to Westover, MA
- Region I: 117k meals, 292k, water, 3k tarps staged at Westover AFB; 117k,meals, 113k water, 1k tarps staged at Joint Base Cape Cod
- 30 pack generators staged at Westover AFB; additional generator pack was cancelled



### Post-Tropical Cyclone Henri – Region II Response - FINAL

Situation: Remnant moisture from Henri is expected to produce additional rainfall of 1 to locally 2 inches in New Jersey, eastern Pennsylvania, and southern New York. By this afternoon, all associated hazards with Henri will exit into the northwest Atlantic Ocean with mostly dry conditions.

#### Impacts:

All shelter operations in NJ/NY concluded operations on Aug 23 (Region II SPOTREP, Aug 23, 9:00 p.m. ET)

#### State Response:

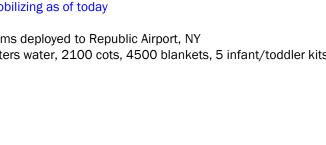
- NYC demobilized virtual EOC at 6:00 p.m. ET
- NY and NJ EOCs at Partial Activation (COVID-19) 10.1
- NY Governor declared a State Disaster Emergency for 8 counties
- Westchester County OEC remains activated; status will be evaluated later today
- Shinnecock Nation of Indians declared a State of Emergency

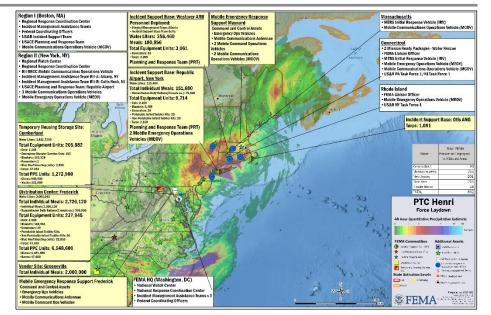
#### **FEMA Response:**

- FEMA Region II
  - RWC reconstituted at Brooklyn at 7:00 p.m. ET
  - IMAT deployed to NY
  - RRCC at Level III Partial activation (dayshift); All ESFs released from Albany, NY except for ESF 6 and DCE Nassau and Suffolk deactivated on Aug 22 LNOs have been released;
- FEMA HQ
  - NWC returned to monitoring; NRCC returned to Level III, day shift
  - Emergency Declaration FEMA-3565-EM-NY approved Aug 22
- MERS
  - All MERS assets released/demobilizing as of today

FEMA

- Logistics
  - Incident Support Base (ISB) teams deployed to Republic Airport, NY
  - Charlie pack (60k meals, 90k liters water, 2100 cots, 4500 blankets, 5 infant/toddler kits) enroute to Region II



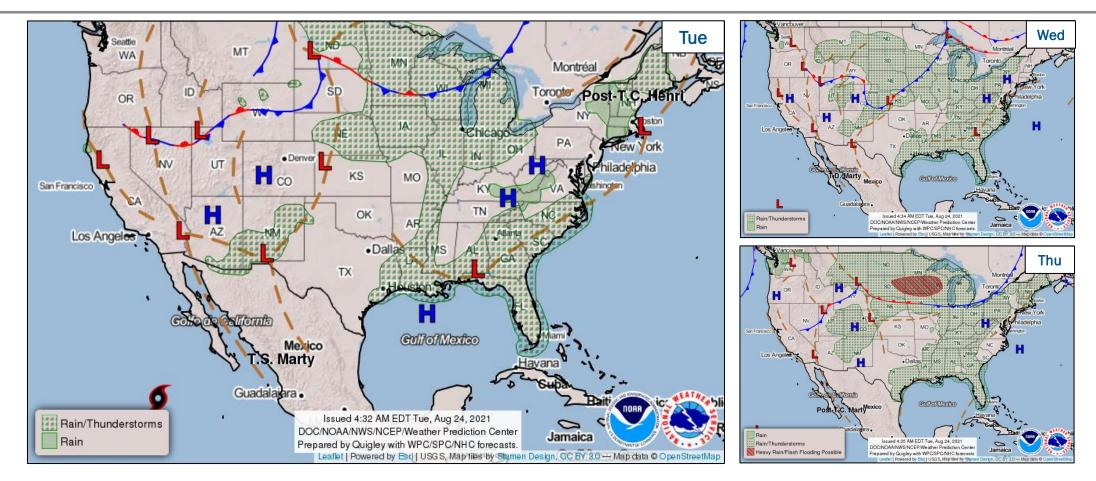


8

**F** 

((A))

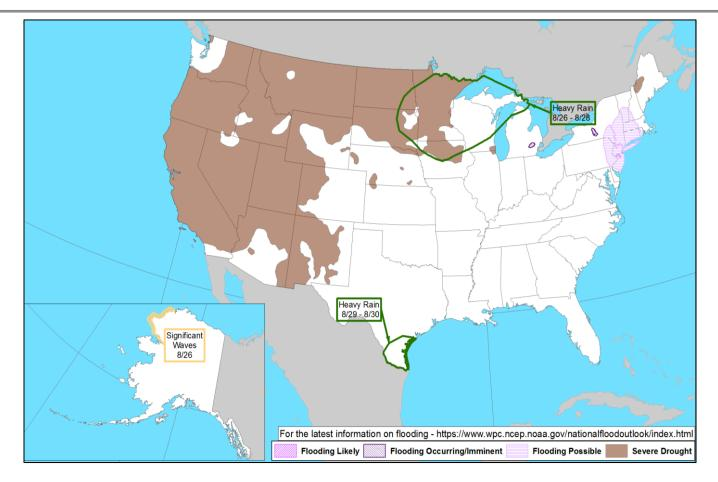
### **National Weather Forecast**





**National Watch Center** 

### Hazards Outlook – Aug 26-30





# **Wildfire Summary**

Fire Name	FMAG #	Acres	Percent	<b>F</b> uctions	Structu	res (Homes	/ Other)	Fatalities	Regna Minnpeg				
(County, ST)	FINIAG #	Burned	Contained	Evacuations	Threatened	Damaged	Destroyed	/ Injuries	/ Injuries	/ Injuries	/ Injuries	IWENTIFIVE MILE	
Dixie	5400-FM-CA	727,896	40% (+2)	M: 3,723 (-1,771)	H: 11,940 (-595)	H: 56	H: 695 (+1)	0/6	MARTI SCHNEIDER SPRINGS				
(Plumas, CA)		(+3,786)		V: 0	0:31(-87)	0: 35	0: 567 (+2)		- / -	-, -		• / •	
Monument	5412-FM-CA	150,011	20%	M: 2,000 (+1,000)	H: 7,100	Н: З	H: 20 (+2)	0/4(+2)	C ORHON				
(Trinity, CA)		(+1,798)		V: 0	0: 6,000	0:0	0: 30		MONUMENT DIXIE				
Caldor (El Dorado,	5413-FM-CA	114,166 (+9,857)	9% (+4)	M: 33,056	H: 16,911	H: 20 (+5)	H: 447 (+102)	0/2	CALDOR GETAT ASXN UTAIT COLORDO State EOC				
CA)		(19,001)		V: 0	0:577	0:9(+2)	0: 168 (+38)		Configurations Configurations FEMA Commentius				
Muckamuck (Okanogan,	5410-FM-WA	13,119	40% (+5)	M: 50*	H: 54	Н: О	Н: О	0/1	CALIFORNIA La Vegas Celosano PLatrao CALIFORNIA Celosano PLatrao				
WA)		(+115)		V: 0	0: 0	0: 0	0: 0	- / -			Los Angeles ARIZONA NEW Distriction Center		
Ford Corkscrew	5411-FM-WA	15,787	56% (12)	M: 811	H:881	H: 5 (+3)	H: 30 (+7)	0/3(+1)	san Diego Lacina Li Paro E Personal March Centra Construction of the Construction of t				
(Stevens, WA)		15,787	50%(12)	V: 0	0: 110	0: 10 (+4)	0: 111 (+34)	0/3(11)	Bay Hendral for Allwood aspectras price. The earlier in the basic PEAk/Antigereent				
Twentyfive Mile	5414-FM-WA	10,826	8%	M: 1,028	H: 688	Н: О	H: 1	0/1					
(Chelan, WA)		(+308)		V: 0	0: 84	0:0	0: 10	·					
Schneider Springs	5415-FM-WA	67,534	3%	M: 240	Н: О	H: 0	Н: О	0/1					
(Yakima, WA)		,		V: 0	0: 0	0: 0	0: 0	,					



\* Includes 50 emergency responders evacuated

\* Includes 50 emergency responders evacuated (Evacuations: M = Mandatory / V = Voluntary; Structures: H = Homes and Mixed Commercial/Residential / O = Non-residential Commercial/Other Minor Structures)

### **Joint Preliminary Damage Assessments**

Decien	State /	Incidente		Number o	Otout Find		
Region L	Location	Incidents	PA	Requested	Complete	Start – End	
		Severe Storms and Flooding	IA	0	0	N/A	
	NUL	Jul 29-30	PA	2	0	TBD – TBD	
	NH –	Severe Storms and Flooding	IA	0	0	N/A	
		Jul 17-19	PA	3	1	8/4 - TBD	
I		Severe Storms and Flooding	IA	0	0	N/A	
	VT	Jul 29	PA	2	0	8/4 - TBD	
		Severe Storms and Flooding	IA	0	0	N/A	
	MA	Jul 16-21	PA	5	0	8/10 - TBD	
N7		Severe Weather	IA	0	0	N/A	
IV	IV NC	Aug 16	PA	4	0	8/25 - TBD	
IV			IA 6	3	8/11 - TBD		
IX	CA	CA August Wildfires	PA	6	2	8/11 - TBD	



### **Declaration Approval – Tennessee**

**Declaration Type:** Major Disaster Declaration – FEMA-4609-DR-TN **Requested:** Aug 22

Date Approved: Aug 23 Incident: Severe Storm and Flooding Incident Period: Aug 21

### **Provides:**

- IA & PA: 1 county
- Hazard Mitigation: Statewide

FCO: Myra M. Shird





# **Major Declaration Request – California**

Declaration Type: Expedited Major Disaster – CA Requested: Aug 23

Incident: Wildfires Incident Period: Beginning July 14 and continuing

**Requested:** 

- IA & PA: 8 counties
- Hazard Mitigation: Statewide





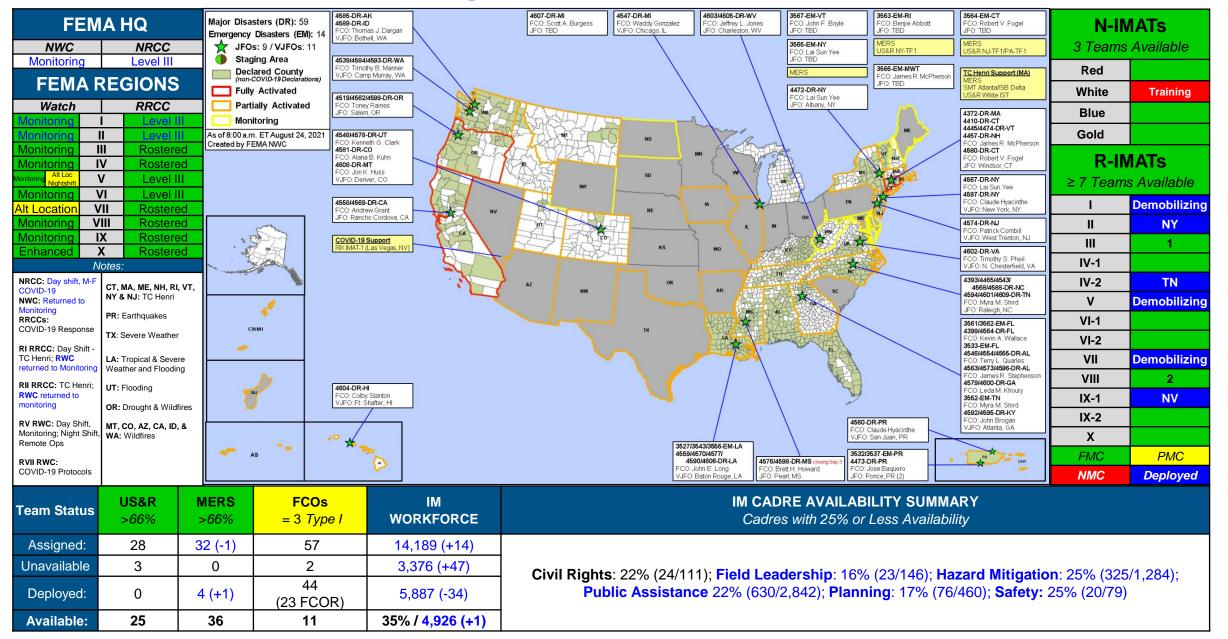


### **Declaration Requests in Process – 6**

State / Tribe / Territory – Incident Description	Туре	IA	PA	HM	Requested
Fort Peck Assiniboine & Sioux Tribes – Severe Storm, Straight-line Winds, and Flooding	DR	Х		X	Aug 3
ND – Severe Storms, Straight-line Winds, and Flooding	DR		X	Х	Aug 9
MO – Severe Storms, Straight-line Winds, and Flooding	DR		X	Х	Aug 13
NE – Severe Storms and Straight-line Winds	DR		X	Х	Aug 18
KY – Severe Storm and Flooding	DR	Х		Х	Aug 19
TN – Severe Storm and Flooding - Approved	DR	Х	X		Aug 22
CA – Wildfires	DR	Х	X	X	Aug 23

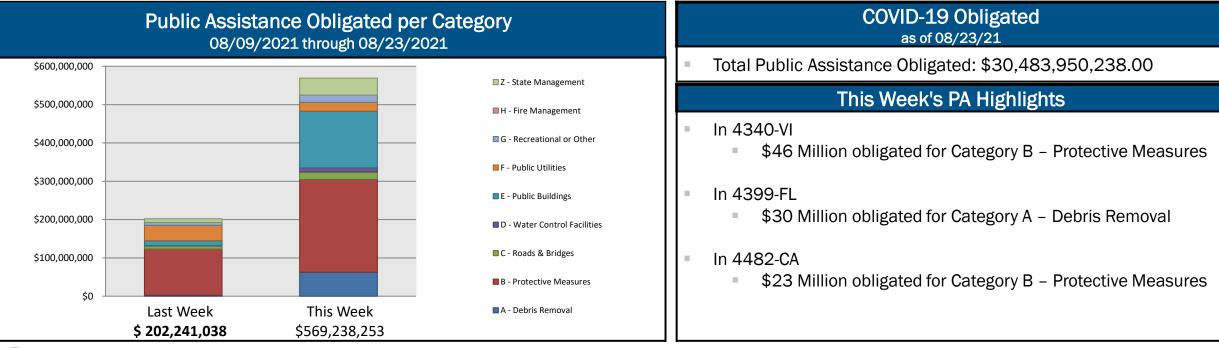


### **FEMA Common Operating Picture**



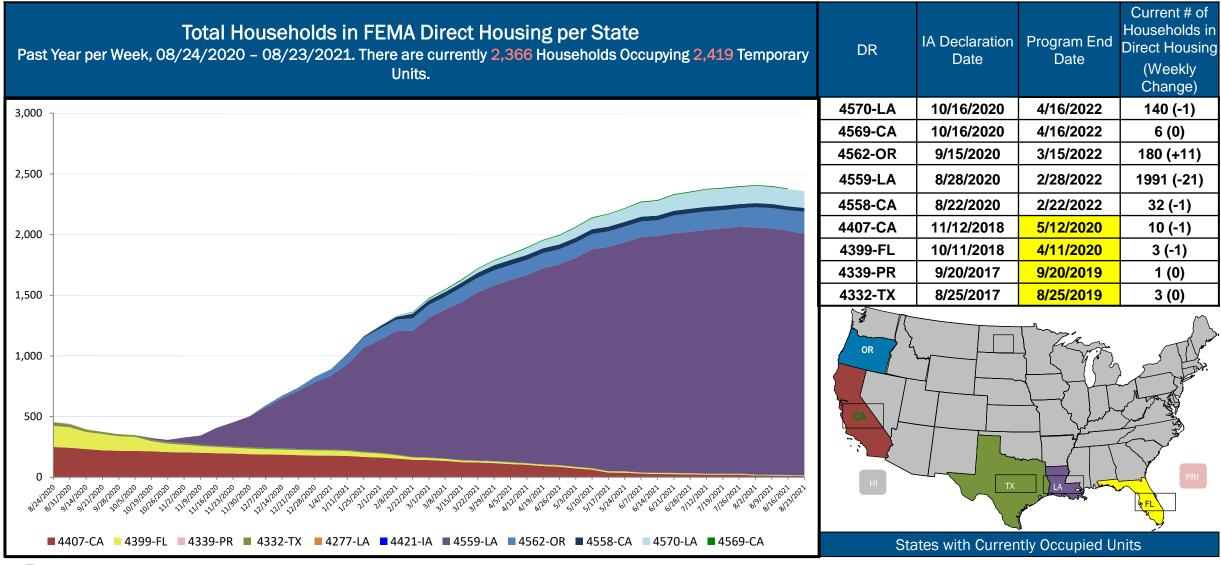
### **Public Assistance Grant Program**

PA Project Worksheets Obligated in past week, as of 08/23/2021 at 1500 ET Emergency Work Permanent Work										
PA Category	A - Debris Removal	B - Protective Measures	C - Roads & Bridges	D - Water Control Facilities		F - Public Utilities	G - Recreational or Other	H - Fire Management	Z - State Management	Total
Number Of PWs Obligated	56	276	56	7	97	20	31	0	77	620
Federal Share Obligated	\$62,877,813.05	\$242,084,384.81	\$19,300,218.03	\$10,930,268.19	\$147,491,953.75	\$23,604,968.30	\$18,559,546.39	\$0	\$44,389,100.12	\$569,238,252.64





### **Direct Housing**



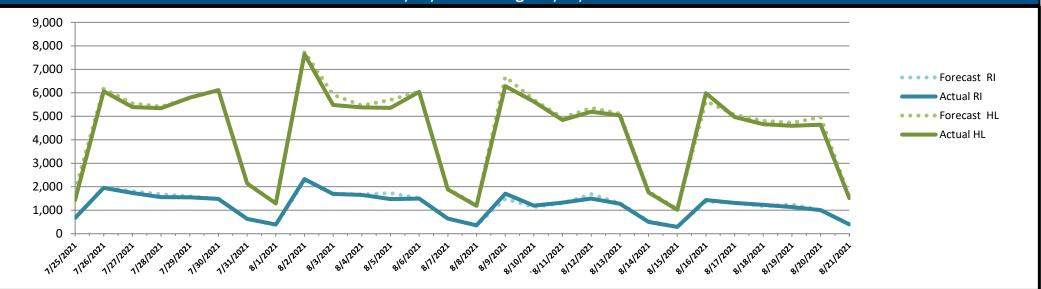


**National Watch Center** 

### **NPSC Call Activity**

NPSC Call Activity in the Past Week 08/15/2021 through 08/21/2021							
Call Type	Projected Calls	Actual Calls					
Registration Intake:	6,801	6,777					
Helpline:	27,814	27,397					
Combined:	34,615	34,174					


NPSC Call Forecasting and Actual Calls Over the Past 4 Weeks 07/25/2021 through 08/21/2021





### **Individual Assistance Activity**

### IHP Approved per Category in the Past 2 Weeks – 08/09/2021 through 08/23/2021



Last Week **\$68,642,411** 

This Week **\$42,607,503** 





### Helping people before, during, and after disasters.



Scan to subscribe to this briefing.