# FEMA National Watch Center **Daily Operations Briefing** Monday, August 21, 2023 8:30 a.m. ET

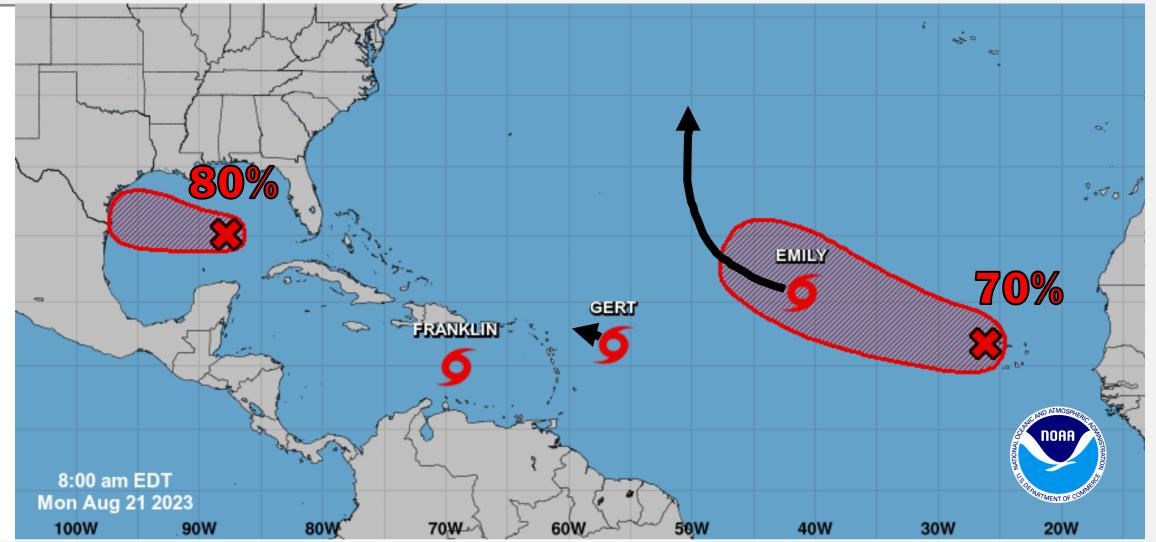


## **National Current Ops / Monitoring**


<ul> <li>New Significant Incidents / Ongoing Ops</li> <li>Post-Tropical Cyclone Hilary - CA</li> <li>Tropical Activity Preparations - Atlantic</li> <li>Wildfires - WA</li> <li>Wildfires - HI</li> </ul>	<ul> <li>Hazard Monitoring</li> <li>Heavy Rain and Flash Flooding - California and the Northern Rockies to the Southwest</li> <li>Critical Fire Weather - Texas</li> <li>Tropical Activity: <ul> <li>Atlantic:</li> <li>Tropical Storm Emily; Tropical Storm Franklin; Tropical Storm Gert</li> <li>Disturbance 1: High (80%); Disturbance 2: High (70%);</li> </ul> </li> <li>Eastern Pacific : <ul> <li>Post-Tropical Cyclone Hilary</li> <li>Disturbance 1: Low (30%)</li> </ul> </li> </ul>
<ul> <li>Disaster Declaration Activity</li> <li>No new disaster activity</li> </ul>	<ul> <li>Event Monitoring</li> <li>No significant events</li> </ul>



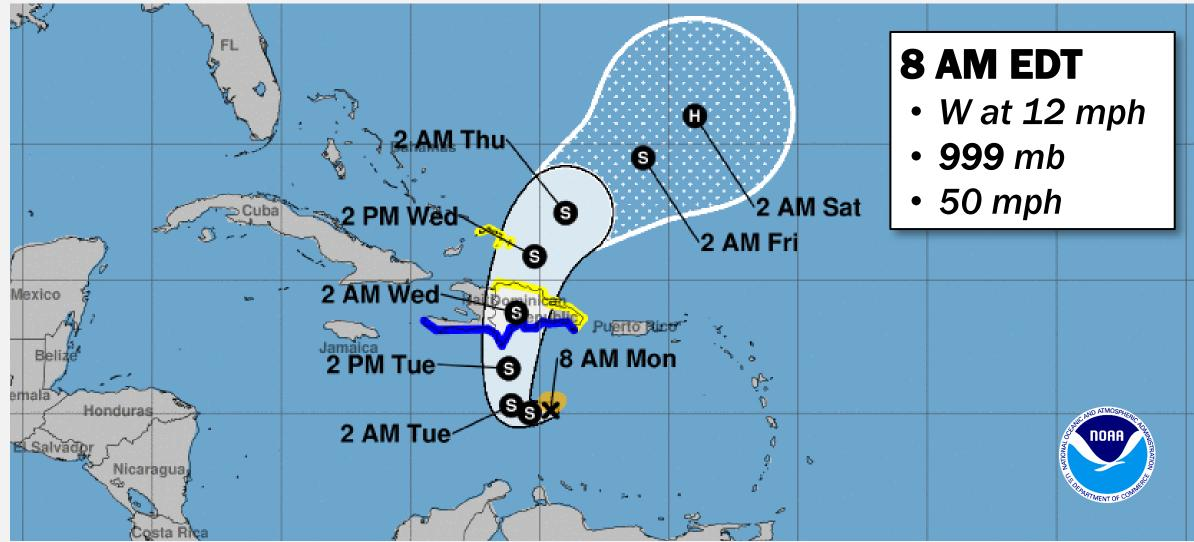
## Atlantic Overview TROPICAL OUTLOOK



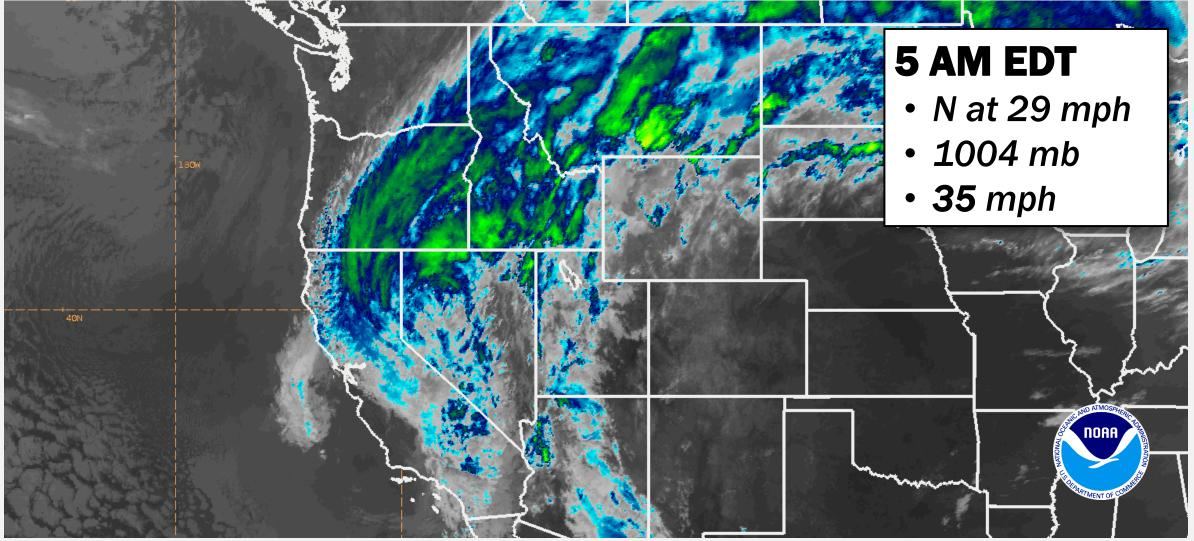
# Tropical Storm Franklin SATELLITE LOOP



## Tropical Storm Franklin FORECAST TRACK



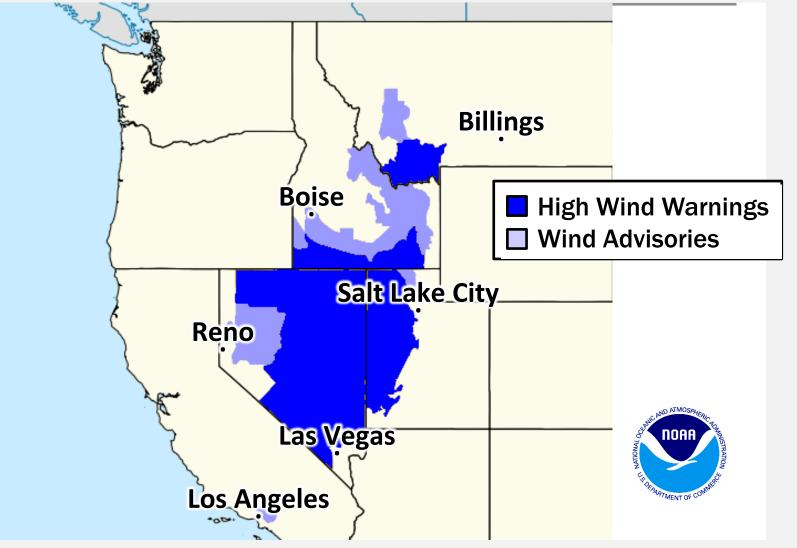
# Post-Tropical Cyclone Hilary SATELLITE LOOP



## Post-Tropical Cyclone Hilary FORECAST TRACK

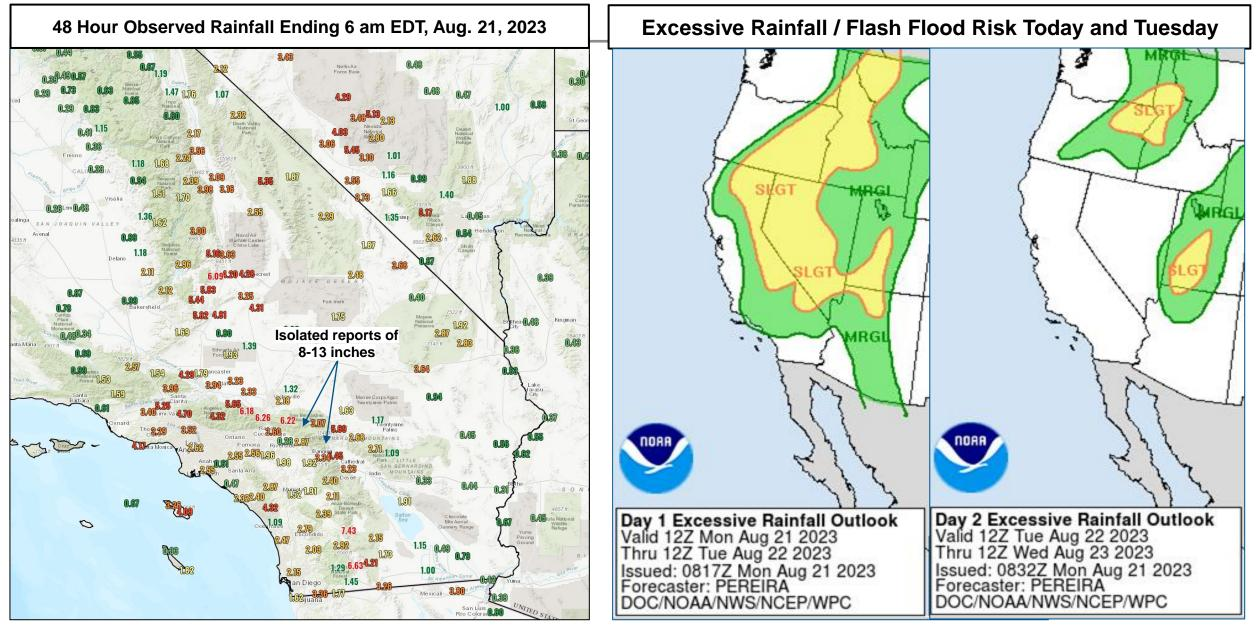


## Post-Tropical Cyclone Hilary HIGH WIND WATCHES AND WARNINGS



## **NWS** Weather Prediction Center

Updated 6 am EDT, Monday, Aug. 21, 2023 - Hurricane Hilary Rainfall Observations and Latest Outlook



## **Post-Tropical Cyclone Hilary – California**

<u>Current Situation:</u> Areas impacted by Post-Tropical Cyclone Hilary are forecasted to receive 3 - 6 inches of rain with isolated areas up to 10 inches, which may result in significant debris accumulation and landslides. Federal resources are prepositioned across the region and are prepared to support impacted communities as requested. Hilary has been downgraded to a Post-Tropical Cyclone

#### Lifelines: (FEMA HQ SLB #2 as of 6:00 a.m. ET, Aug 21) Safety and Security:

#### CA:

- USCG pre-positioning search and rescue assets in San Diego, Sacramento, Forward Operation Base Mugu
- 19 NGB personnel and 8 high-water vehicles staged in California
- 3 homeless encampments in LA and Ventura counties removed for flooding risk; 5 encampments in OC evaluated for removal
- Evacuation warning issued and approximately 9k residents evacuated from affected areas

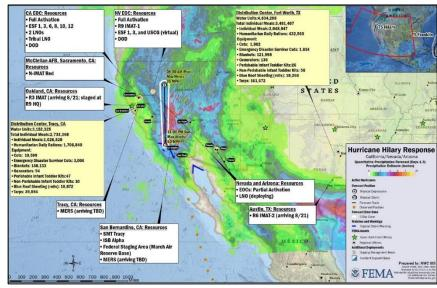
#### NV:

 100 NGB personnel and 24 high-water vehicles staged in Nevada. 350 additional personnel requested with projected fulfilment by Aug 23

#### Food, Hydration, Shelter:

- Meals, water, cots, blankets, DME, CMS, CUSI, infant and toddler kits all pre staged March Air Reserve Base
- 17 truckloads of commodities and 3 truckloads of command-andcontrol equipment ready to deploy if requested at March Air Reserve Base
- 3 shelters in El Centro, Mission Viejo, and Redlands





#### Health and Medical: (FEMA HQ SLB #2 as of 6:00 a.m. ET, Aug 21)

- Catalina Island Medical Center sheltering-in-place; generator with 5 days of fuel on hand
- All 5 hospitals running under normal operations
- Generators, bill of materials kits and fuel staged at DC Tracy
- HHS deployed 16 (+7) personnel to support preparedness and response operations

#### Energy:

- Minimal power outages reported across the state (Eagle-I DOE, as of 2:00 a.m. ET, Aug 21)
- Generators, bill of materials kits and fuel staged at DC Tracy

#### Communications:

- 45 (+11) total zip codes with degradation in service statewide
- 5 (+1) MERS personnel arrived in Tracy, CA on Aug 20; 7 enroute to Victorville, CA

#### Transportation:

- Commercial Logistics Augmentation (CLASS) & National Cross Dock/ISB transportation contracts being prepared
- Metrolink& North County Transit District will modify or cancel service as needed in San Clemente & San Diego counties

#### State / Local Response:

CA EOC at Full Activation (Flooding/Heat); Governor declared a SOE NV EOC at Full Activation, Virtual Nightshift (Flooding); Governor declared a SOE

#### FEMA / Federal Response:

#### Region IX:

- IMAT-1 deploying to NV EOC
- 2 LNOs deployed to CA; 1 LNO deploying to NV; Tribal LNOs activated
- ESFs 1, 3, 6, 8, 10, 12 and DoD activated
- FEMA HQ
- $\circ$  NRCC is activated 24/7
- National IMAT Red deployed to CA; National IMAT Gold is on Alert
- FEMA Region III R-IMAT deployed to CA
- Staging Management Team (SMT) and Incident Support Base (ISB) teams deploying to CA
- Disaster Survivor Assistance Strike Team (DSAT) activated in CA
- MERS support deploying to DC Tracy, Temecula, and southern CA
- Federal Staging Area (FSA) established at March Air Reserve Base (ARB)
- 2 FEMA US&R Type 3 Task Forces with 45 personnel each on alert to support California and Nevada

Please see the NRCC Senior Leadership Briefing published twice daily at 6 am and 6 pm for additional details.

### **Tropical Activity Preparations – Atlantic**

#### **Current Situation:**

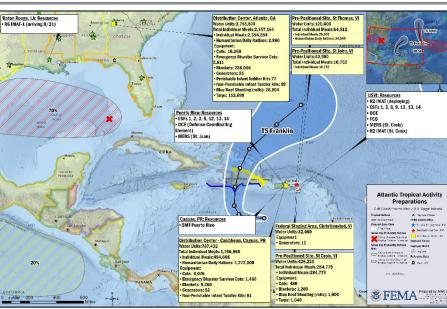
FEMA continues to prepare for possible response and recovery efforts focusing on FEMA Regions II, IV, and VI. The National Hurricane Center is monitoring several tropical disturbances in the Atlantic and the Gulf of Mexico that may pose a threat to US interests over the next several days.

#### State / Local Response:

- TX EOC at Monitoring (wildfire activity)
- FL EOC Partial Activation (TC Ida)
- MS EOC Partial Activation (Severe Weather)
- AL & TN Monitoring (Severe Weather)
- LA, PR and USVI EOCs at Normal Operations; VITEMA and PREMB are monitoring for potential activation

#### FEMA / Federal Response:

- Region IV
  - $\circ$   $\,$  Monitoring potential tropical weather threats will further assess situation today
  - RRCC, DIVS, and IGA rostered
- Region VI
  - RRCC rostered
  - IMAT-1 is deploying to Baton Rouge, LA today
  - IMAT-2 is deploying to Austin, TX today



#### FEMA / Federal Response:

- Region II (FEMA RII SLB 20AUG23)
  - RWC is Monitoring
  - RRCC will activated at Level III (Day shift only) with ESFs 1, 2, 3, 8, 12, 13, 14 and DCE
  - Response and Recovery Augments deploying to PR and USVI
  - IMAT deployed to St. Croix with ESFs 1, 3, 8, 9, 12, 13, 14 and DCE
  - Collateral IMAT deployed to St. Thomas with ESFs 1, 2, 3, 8, 12, 13, 14 and DCE
  - Ad-Hoc IMAT deployed to PR
  - LNOs deploying upon activation of EOCs
  - FCOs deployed to PR and USVI
  - $\circ~$  LNO deployed to NRCC
  - PREMB activating to partial activation at 0800 including all 10 zones
  - $\circ~$  All resources deployed for RII
- FEMA HQ
- NRCC activated (day shift)
- Staging Management Team (SMT) deployed to PR
- Disaster Survivor Assistance (DSA) placed on Alert
- MERS support deploying to USVI and PR



## **Spokane Co. Wildfires – Washington**



Situation: On August 18, 2023, the Gray and Oregon Fires in Spokane County, Washington, began. The Oregon Fire is burning at the Pend Oreille County boundary and the Gray Fire is burning on public and private land near Medical Lake (pop 5,060). As fire speeds drop, better understanding of how the fires will affect the infrastructure will be available. In Spokane County, there are now 7 other smaller wildfires burning.

#### Lifelines Impacts: (Washington State EOC Report as of 9:55 p.m. ET, Aug 20)

#### Safety and Security:

 Approximately 20,170 total acres burned, 1,850 total residences threatened, 220 total residences destroyed; 1 confirmed fatality

#### Food, Hydration, and Shelter:

- Mandatory evacuations
  - Oregon Road Fire 4,000 (ISS 209)
  - o Gray Fire 1,000
- Boil Water Advisory: Portions of Medical Lake
- Red Cross reports three shelters with 226 occupants overnight

#### Health and Medical:

- Air Quality Index: Very Unhealthy to Hazardous
- Eastern Washington Hospital: Running on generator power

#### Energy:

Minimal power outages throughout the state of Washington

#### Communications:

- Limited telecommunications due to impacted cell towers in the area surrounding the Gray Fire
- Eastern State Hospital: Primary and secondary fiber cut

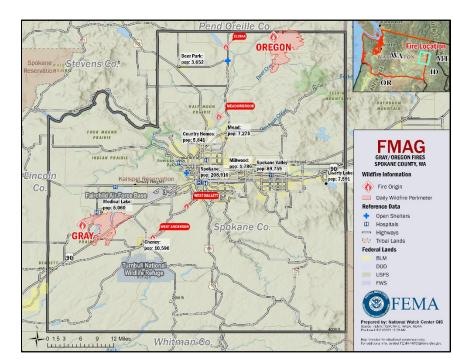
#### Transportation:

 All of SR 902 closed in both directions until further notice. All of SR 904 closed in both directions until further notice. SR231 is closed from MP 28 near Reardan to MP 1 at Sprague. I-90 closed in both directions from MP 245 to MP 277.7 until further notice.

#### Hazardous Material:

 Increased risk of hazardous materials due to burning fuels across Spokane County





#### State / Local Response:

- WA at Full Activation (Fire Season)
- Governor declared a State of Emergency
- Activated ESFs 1, 2, 4, 5, 6, 7, 8, 11, 12, 13, 14, 15, 20

#### FEMA / Federal Response:

- FMAGs approved Aug 19
- Region X to elevate to Level III Enhanced Watch this morning
  - FEMA LNO is deployed to State EOC

## Wildfires – Hawaii

<u>Current Situation:</u> FEMA and federal partners continue to support the state of Hawaii in response and recovery efforts from Hawaii Wildfires. Mission priorities remain focused on Search & Rescue, fire containment, and damage assessments in the impacted area (Maui County). All congregate sheltering missions are expected to be complete today as survivors finalize transitions to permanent housing solutions and Transitional Assistance.

#### Lifelines Impacts: (SLB #11 as of 2:27 a.m. ET Aug 20) Safety and Security:

- Phased re-openings for most public schools
- USAR continue to conduct secondary low searches and secondary high searches
- USCG granted safety zone exception to Maui FD; Dive Team to begin underwater search and recovery of remains from Lahaina Harbor
- 2 Burned Area Emergency Response (BAER) team members will begin work today, one additional team member will assist on Monday

#### Food, Hydration, and Shelter:

- Congregate Shelters Open: 3 (-2); total midnight count: 16 (-24)
  - ARC-managed: 2 (-1) sites; midnight count: 9 (-16)
  - Independent-managed: 1 (-1) sites; midnight count: 7 (-8)
- Non-Congregate Shelters Open: 8 (+2); midnight count: 1,821 (+595)
- 34 (-1) feeding locations with 124,550 (+102,580) meals served *Health and Medical:*
- 114 confirmed fatalities; 67 fire-related injuries
- BH team is fully operational providing force health protection and behavioral health services (SOC IM SLB, 8:00 p.m. ET, Aug 20)

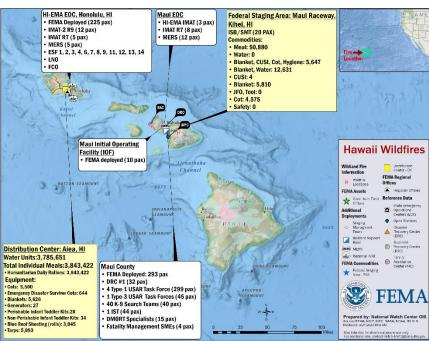
#### Water Systems:

 USACE delivered a total of 7 back-up generators (3 to Dept. Water Supply and 4 to water systems booster pump sites)

#### Energy:

- 1,905 customers remain without power in Maui
- Estimated time of power restoration: West Maui (areas that can be accessed) – Aug 20-26; central Maui (Alaluana above Olinda) – Aug 27





Maui

Food, Hydration

#### Communications: (Maui County)

- All cell towers have been restored
- 2,194 landline/cable subscribers have been restored; 14.5k subscribers out of service in the disaster area (includes loss of equipment and internet service)
- 15 Portable cellular units in service in Maui
- Permanent fiber services repaired and restored between Kahana and Kapalua Airport area; cellular and internet services back online for residents in the area

#### Transportation:

**6**7)

- 3 Temporary Flight Restrictions (TFR) in effect for Maui County
- Access limited for Honoapi'ilani and Lahaina Bypass Roads: open to the public during the day and evening; limited to residents and first responders overnight
- USCG Safety Zone in effect: access authorized on a case-bycase basis

#### State / Local Response:

HI state EOC at Full Activation / Gov declared a SOE

((A))

#### FEMA / Federal Response:

- FEMA-4724-DR-HI approved Aug 10
- Region IX RWC continues to monitor
  - $\circ~$  IMAT-2 with ESFs 1 through 15 and DCE deployed to HI
  - $\circ$   $\,$  1 LNO deployed to HI EOC (Oahu), 1 LNO in Maui  $\,$
  - $\circ~$  1 FCO in Maui, 1 in Oahu
- HQ:
  - Region VII IMAT deployed to HI
  - US&R: Blue IST, 4 NIMS Type 1 task forces, 1 NIMS Type 3 task force, 2 Mission Ready Packages Canine Search, and 35 single resource Canine Search Teams
  - o MERS personnel deployed to HI
  - Staging Management Team (SMT) and Incident Support Base (ISB) team deployed to Maui
  - Disaster Recovery Center (DRC) open
  - NWC continues to monitor in coordination with Region IX; the next update will be in the 5:00 p.m. ET FEMA National Situation Report

#### **National Watch Center**

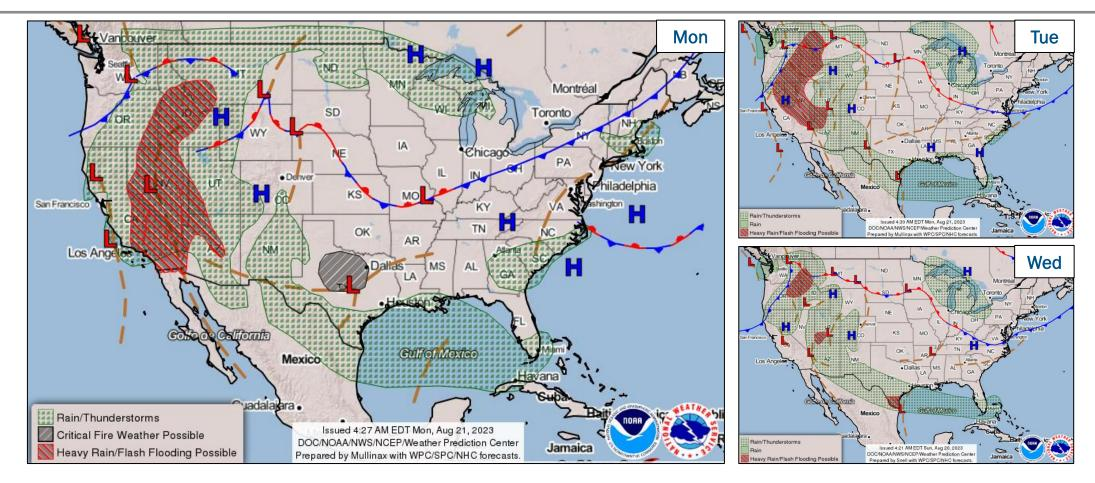
## Wildfire Summary

Fire Name		Acres	Percent	Fucquetions	Structures (Homes / Other)		Structures (Homes / Other)			Fatalities /
(Co., ST)	FMAG #	Burned	Contained	Evacuations	Threatened	Damaged	Destroyed	Injuries		
Lost Horse Creek	5473 EM AK	9,317	23%	M: Lifted	Н: О	Н: О	Н: О	0 / 2		
(Fairbanks North Star 5473-FM-AK Borough, AK)		(-188)	23%	V: 0	0: 0	0: 0	O: 0	0/2		
River Road East		13,414	001	M: 0 (-416)	H: 215 (+15)	Н: О	Н: О	0.40		
(Sanders, MT)	5480-FM-MT (	(+1,463)	0%	V: 0	0: 50 (-15)	0: 0	O:	0/0		
Gray		10,014		M: 1,000	H: 850	Н: О	H: 185	1 / 0		
(Spokane, WA)	5479-FM-WA	(+508)	10% (+10)	V: 0	0:	0: 0	0: 0	1/0		
Oregon		10,142	100((1110)	M: 4,000	H: 1,000	H: 12 (+12)	H: 80 (+10)	0 ( 1 ( 1 1 )		
(Spokane, WA)	kane, WA) 5481-FM-WA (+1,830)	10% (+10)	V: 0	0: 1,000 (+818)	0: 15 (+15)	0: 80 (+80)	0/1(+1)			

(Evacuations: M = Mandatory / V = Voluntary; Structures: H = Homes and Mixed Commercial/Residential / O = Non-residential Commercial/Other Minor Structures)



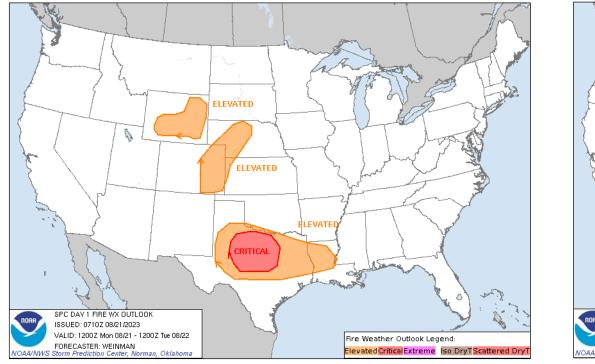
### **National Weather Forecast**



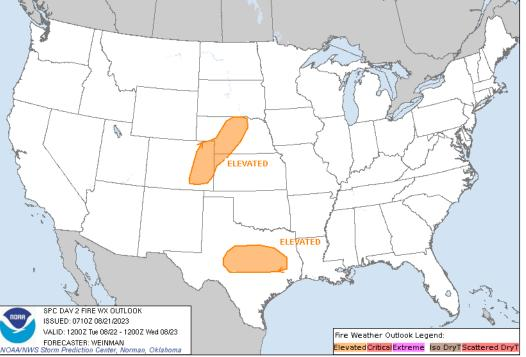


**National Watch Center** 

### **Fire Weather Outlook**



Today



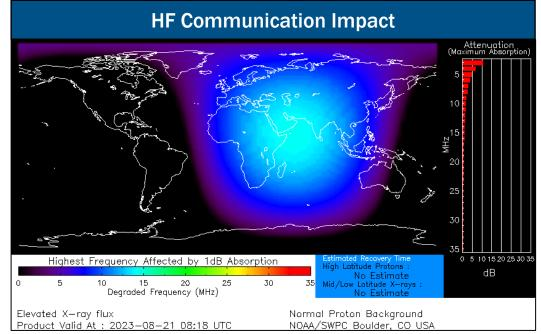
Tomorrow




## **Space Weather Outlook**

Minor	Space Weather Activity	Geomagnetic Storms	Solar Radiation	Radio Blackouts			
Past 24 Hours	None	None	None	None			
Next 24 Hours	urs None None None		None				
For further information on NOAA Space Weather Scales refer to: http://www.swpc.noaa.gov/noaa-scales-explanation							

For further information on Sunspot Activity refer to: <u>https://www.swpc.noaa.gov/phenomena/sunspotssolar-cycle</u>

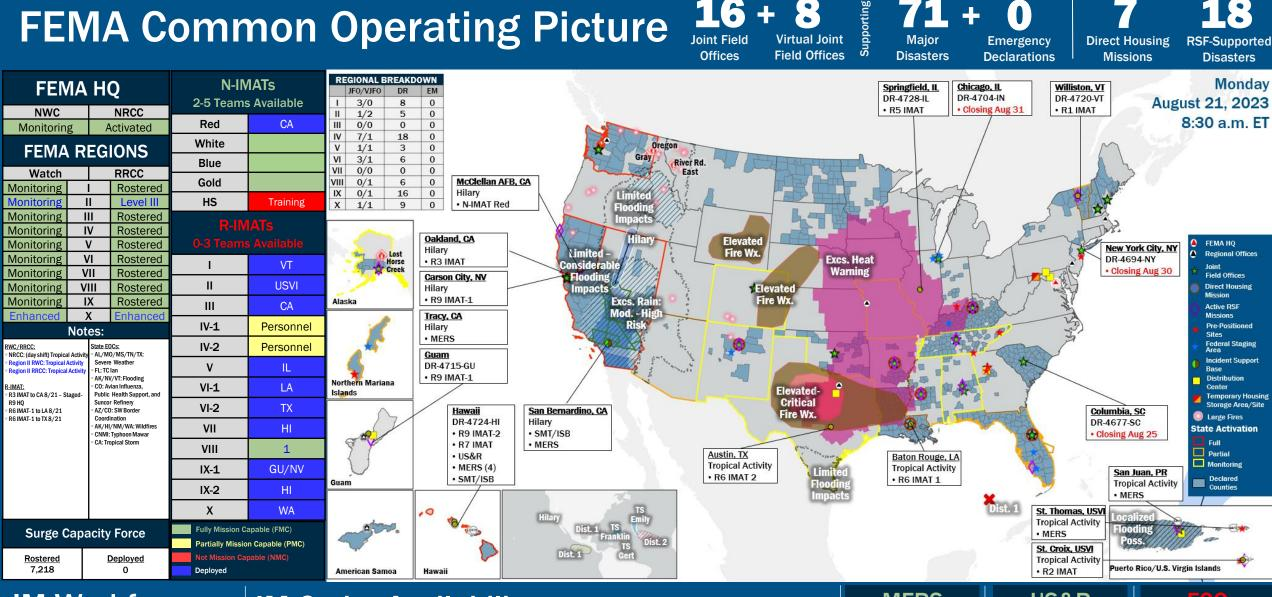








### **FEMA Common Operating Picture**



### **IM Workforce**

13.575 Assigned 4.254 (-16) Unavailable 6,508 (-40) Deployed

#### 21% (+1) / 2,813 (+56) Available

### **IM Cadre Availability**

16 Cadres ≤ 25% Availability

16 + Joint Field Vi

8

**Virtual Joint** 

Major

Emergency

Civil Rights: 11% (15/141); Disability Integration: 5% (3/55); Disaster Survivor Assistance: 23% (267/1,171); External Affairs: 14% (68/499); Environmental Planning and Historic Preservation: 17% (135/809); Field Leadership: 10% (13/135): Hazard Mitigation: 17% (210/1.249): Human Resources: 14% (23/170): Interagency Recovery Coordination: 22% (64/294); Information Technology: 22% (140/642); Logistics: 15% (231/1,513); Operations: 12% (42/344); Public Assistance: 6% (141/2,173); Planning: 6% (30/463); Safety: 6% (5/80); Security: 9% (13/139)

MERS	US&R	FCO
≥ 66%	≥ 66%	
36 Assigned	28 Assigned	48 Assigned
0 Unavailable	1 Unavailable	8 Unavailable
7 (+2) Deployed	5 Deployed	37 (23 (FCOR) Deploye
29 (-2) Available	22 Available	3 Available

**Direct Housing** 

**RSF-Supported** 

## **Joint Preliminary Damage Assessments**

Derter	State /	State /	IA	Number o	f Counties	
Region	Region Location Incident		PA	Requested	Complete	Start – End
	СТ	Flooding	IA	0	0	N/A
	CI	Jul 9-10	PA	1	0	8/9 – TBD
	NH	Flooding	IA	0	0	N/A
I I	I NH	Jun 17 and continuing	PA	10	0	7/24 – TBD
	VT Flooding Aug 3-8	Flooding	IA	0	0	N/A
		Aug 3-8	PA	2	0	8/21 - TBD
	Flooding	Flooding	IA	2	2	8/2 - 8/10
III PA	Jul 15-16	PA	2	0	8/2 – TBD	
1) /	Severe Storms and Tornado		IA	1	0	8/22 – TBD
IV TN	IIN	Aug 7	PA	11	0	8/22 - TBD
V		IL Severe Storms and Flash Flooding Jun 29 – Jul 2	IA	1	1	7/24 - 7/28
v	IL		PA	14	0	7/24 – TBD



## **Joint Preliminary Damage Assessments**

Decien	State /	Incident	IA	Number o	Chart End	
Region Location		Incident	PA	Requested	Complete	Start – End
	мо	Severe Storms and Flooding	IA	0	0	N/A
VII	MO	Jul 29 and continuing	PA	31	0	8/15 - TBD
VII	VII Severe Storms and Flooding	Severe Storms and Flooding	IA	0	0	N/A
	N5	KS Jun 27 and continuing	PA	31	0	TBD
v		, Glacier Outburst Flooding Juneau		1	0	8/23 - TBD
	AK Aug 4-6	PA	1	0	8/23 - TBD	



## **Declaration Requests in Process – 13**

State / Tribe / Territory – Incident Description	Туре	IA	PA	HM	Requested
MI – Flooding	DR		Х	Х	Jun 15
OH – Train Derailment	DR	Х	Х	Х	Jul 3
CO – Severe Storms, Tornadoes, and Flooding	DR		Х	Х	Jul 27
NH – Severe Storms, and Flooding	DR		Х	Х	Jul 28
PA – Severe Storms, Straight-line Winds, and Flooding	DR	Х	Х	Х	Jul 31
AK – Flooding	DR	Х	Х	Х	Aug 1
WY – Flooding	DR	Х	Х	Х	Aug 1
IA – Flooding	DR		Х	Х	Aug 3
Burns Paiute Tribe – Severe Storms, Flooding, Landslides, and Mudslides	DR		Х	Х	Aug 10
UT – Flooding	DR		Х	Х	Aug 11
ME – Severe Storms and Flooding (Jun 26)	DR		Х	Х	Aug 16
ME – Severe Storms and Flooding (Jun 29)	DR		Х	Х	Aug 16
KY – Severe Storms, Flooding, Straight-line Winds, and tornadoes	DR	Х			Aug 18





### Helping people before, during, and after disasters.



Scan to subscribe to this briefing.