FEMA National Watch Center Daily Operations Briefing Sunday, August 20, 2023 8:30 a.m. ET

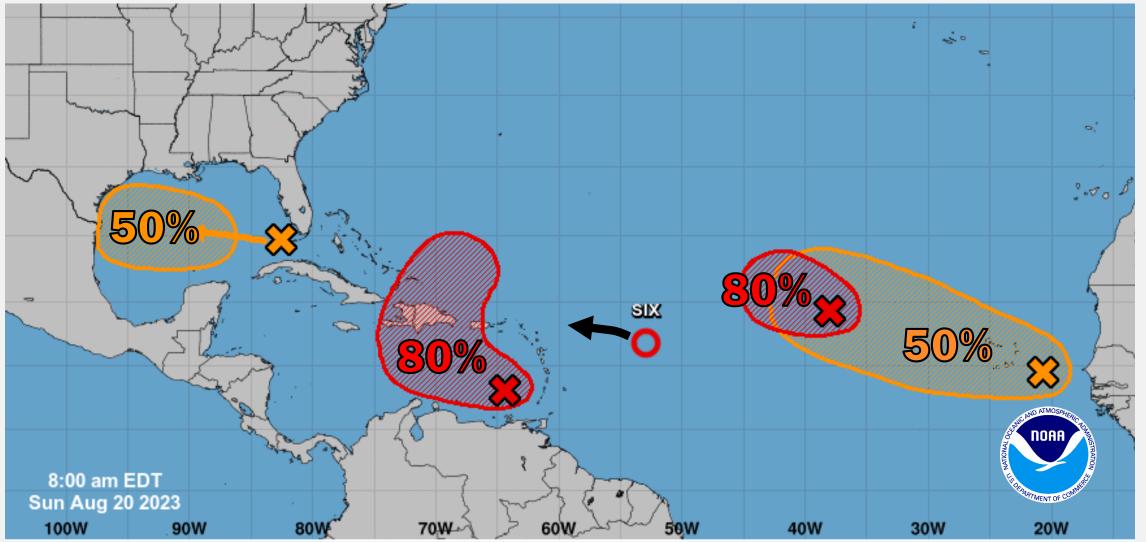


National Current Ops / Monitoring

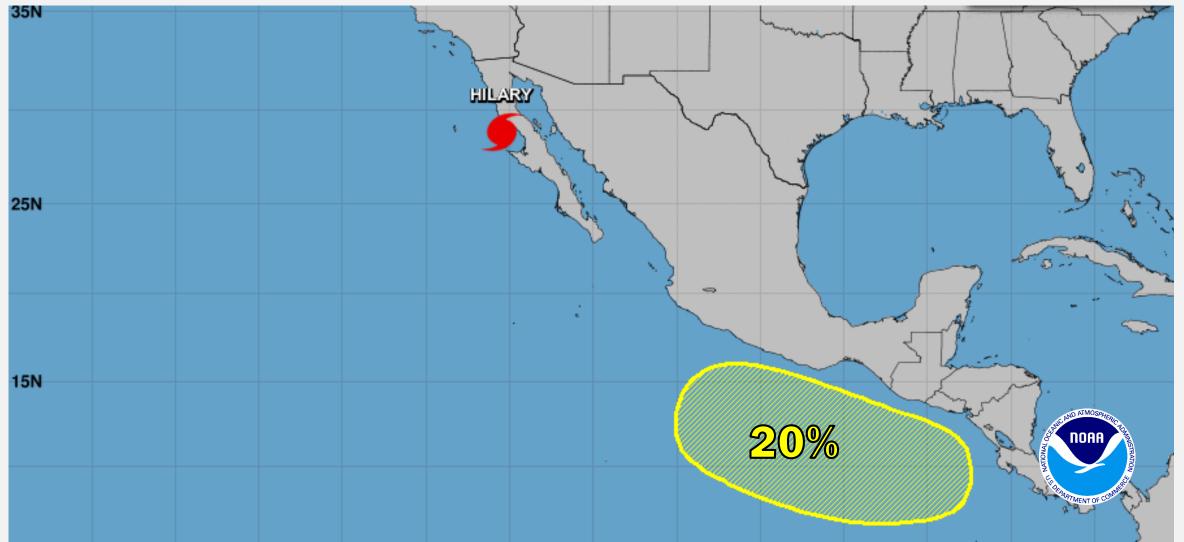
 New Significant Incidents / Ongoing Ops Wildfires - HI Hurricane Hilary Preparations - California Tropical Activity Preparations - Atlantic 	 Hazard Monitoring Heavy rain and flash flooding - California, Northern Intermountain, Central Great Basin and the Southwest Severe thunderstorms - California Tropical Activity: Atlantic: Tropical Depression Six Disturbance 1: High (70%); Disturbance 2: High (70%); Disturbance 3: Medium (50%); Disturbance 4: Medium (40%) Eastern Pacific : Hurricane Hilary (CAT 1) Disturbance 1: Low (20%)
 Disaster Declaration Activity No new disaster activity 	 Event Monitoring No significant events



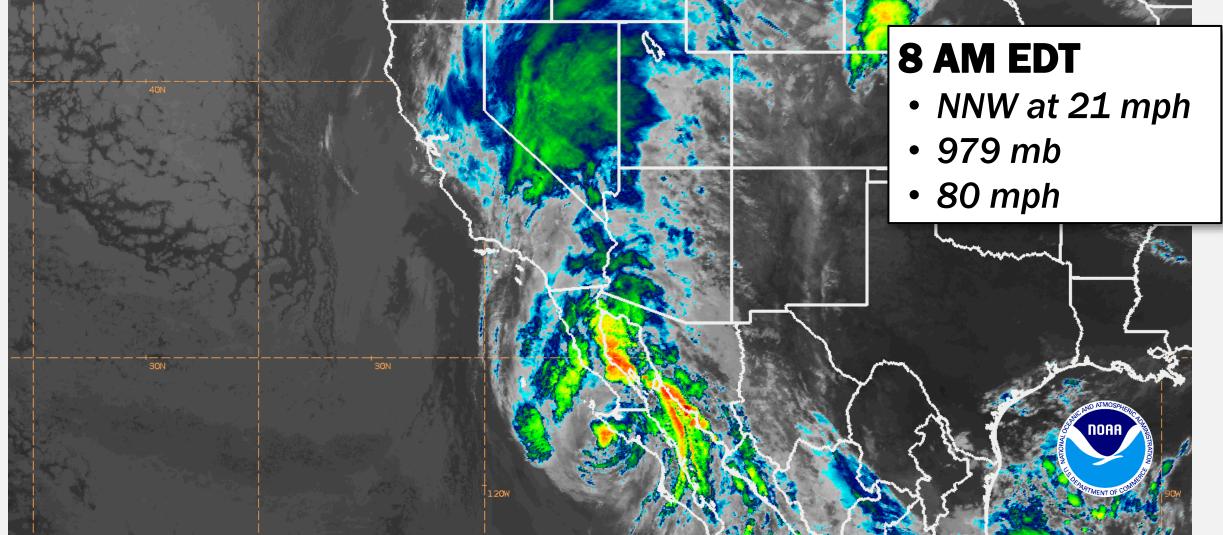
Atlantic Overview TROPICAL OUTLOOK



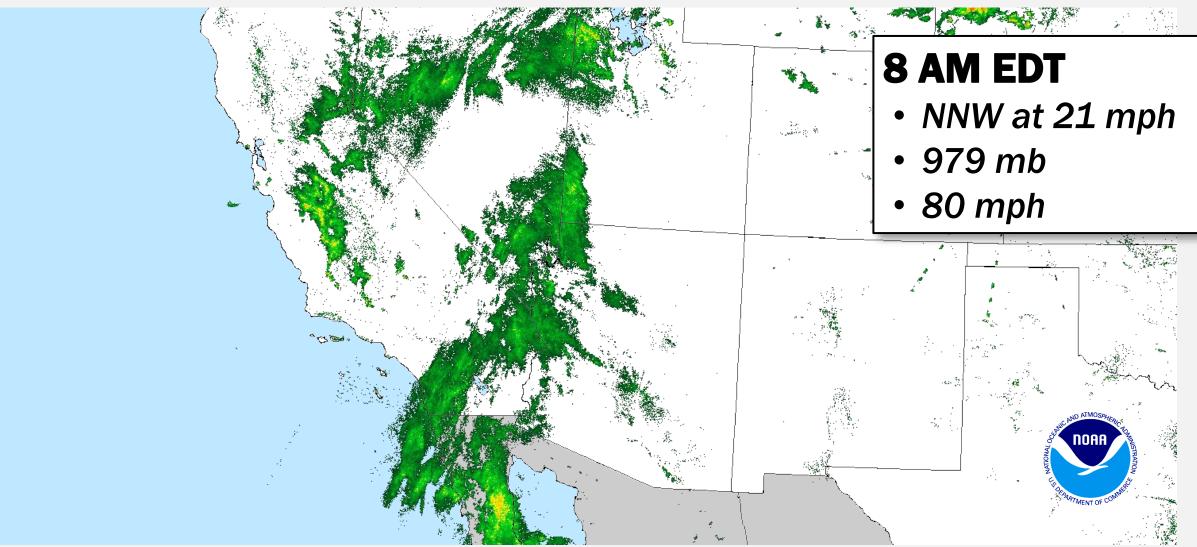
East Pacific Overview TROPICAL OUTLOOK



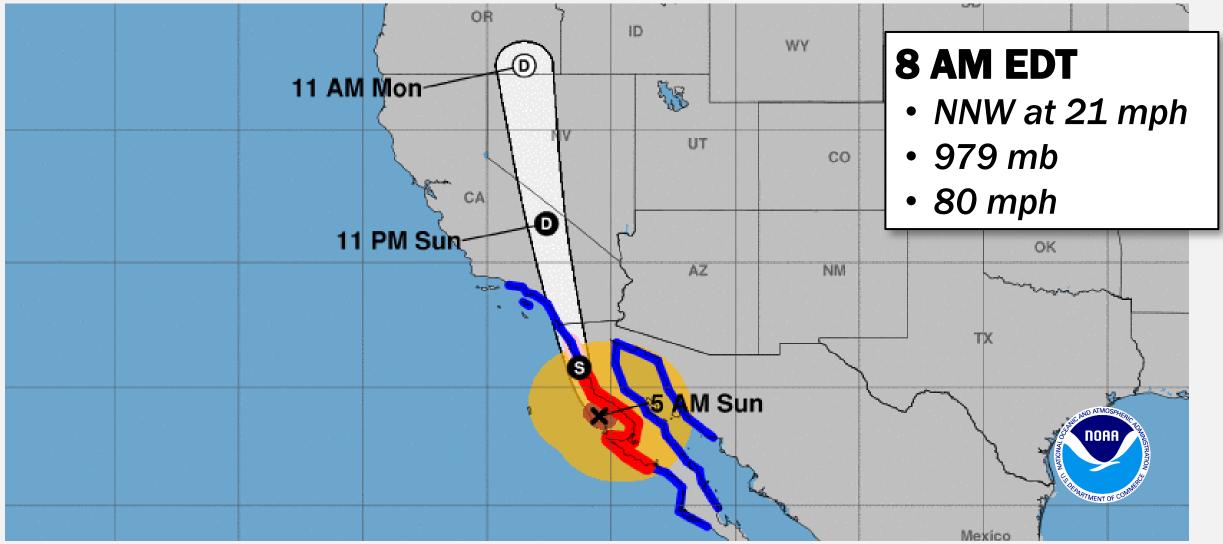
Hurricane Hilary SATELLITE LOOP



Hurricane Hilary RADAR LOOP



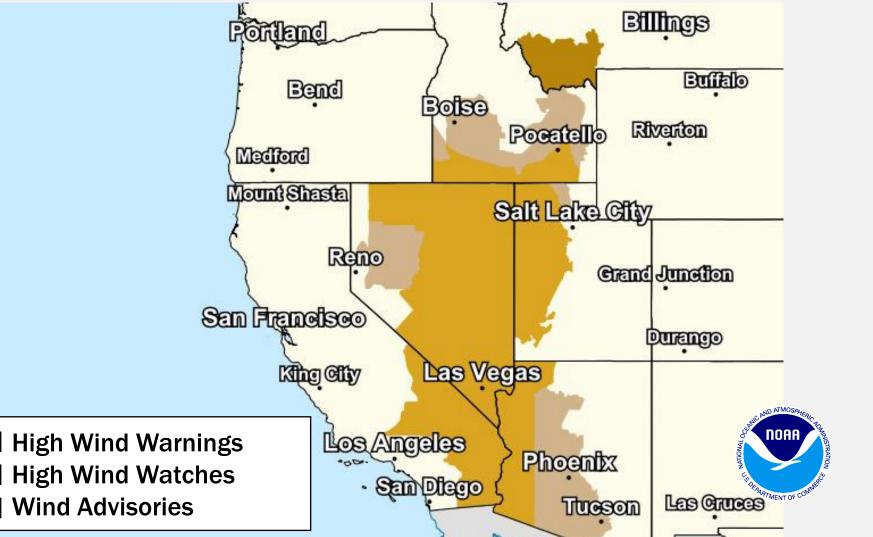
Hurricane Hilary FORECAST TRACK



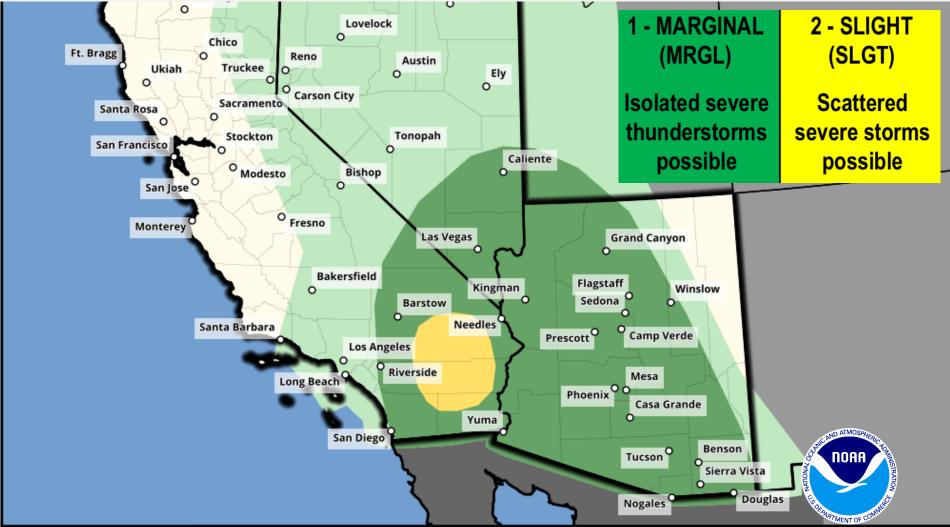
Hurricane Hilary TROPICAL STORM WARNINGS



Hurricane Hilary HIGH WIND WARNINGS

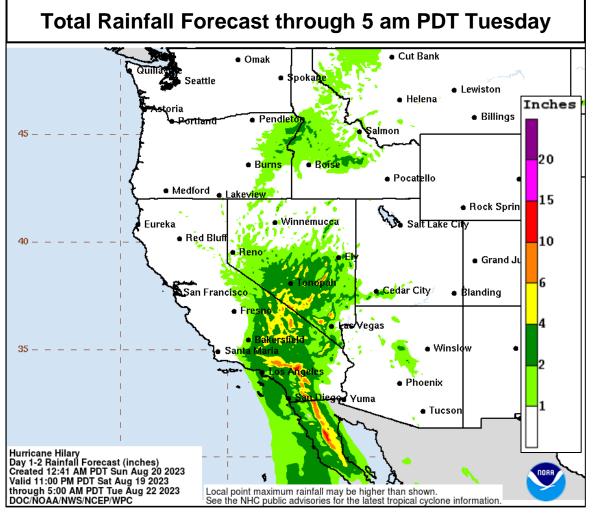


Hurricane Hilary SEVERE WEATHER OUTLOOK TODAY



NWS Weather Prediction Center

Updated 6 am EDT, Sunday, Aug. 20, 2023 - Hurricane Hilary Latest Rainfall Forecasts and Information



- Southern California and southern Nevada: 3-6 inches, with isolated 10 inches
- Eastern Oregon and Idaho: 1-3 inches, isolated 5 inches

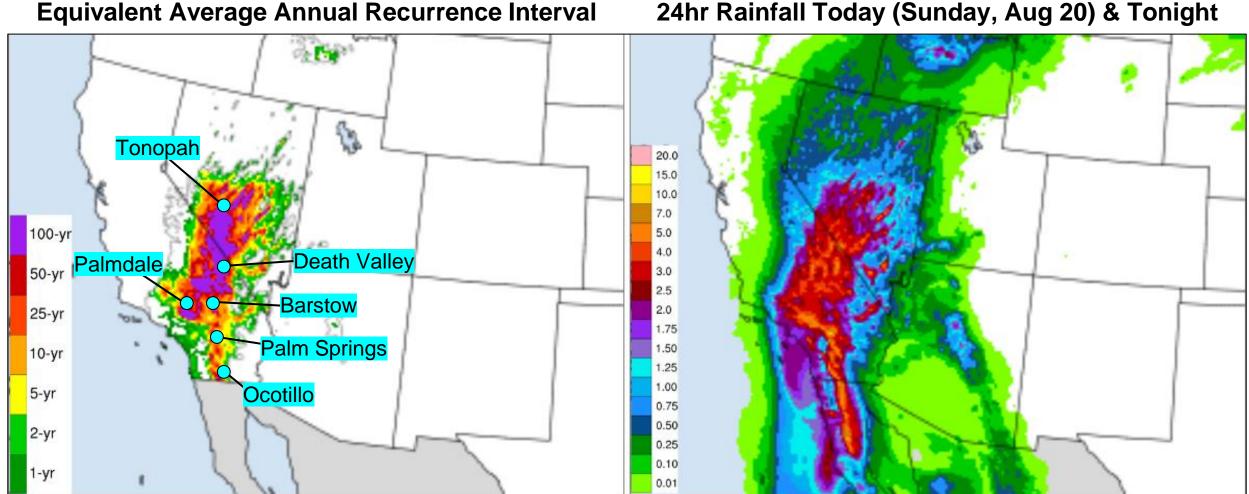


- HIGH RISK has expanded into S NV, now includes ~5 million people
- Dangerous to locally catastrophic flooding impacts are expected
- Locally significant rainfall will be possible well inland in OR/ID



NWS Weather Prediction Center

Updated 6 am EDT, Sunday, Aug. 20, 2023 - Hurricane Hilary Latest Rainfall Forecasts and Information



24hr Rainfall Today (Sunday, Aug 20) & Tonight

FEMA

Heaviest rainfall rates are expected to arrive in these areas this afternoon into this evening

Hurricane Hilary – Preparations – California

Current Situation: (RIX SLB #2, as of 12:30 a.m. ET, Aug 20)

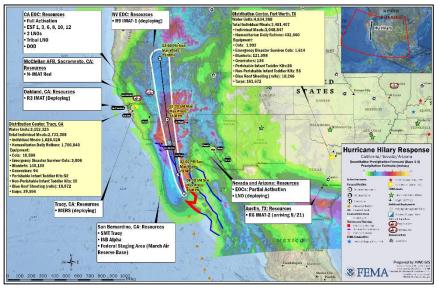
FEMA continues to support the ongoing response and recovery operations for potential flood impacts in the southwestern US from Hurricane Hilary. Hilary is expected to weaken to a tropical storm before reaching southern CA and tropical storm conditions are expected to begin in southern California today. Tropical Storm Warnings are in effect from the CA/Mexico border to Point Mugu and for Catalina Island. Flash, urban, and arroyo flooding, as well as landslides and debris flows, are likely as a result of potentially historic rainfall may affect the Southwest border mission.

Potential Impacts: (RIX SLB #2, as of 12:30 a.m. ET, Aug 20)

CAL OES has published Priority Areas of Concern; these areas are likely to experience flooding, downed power poles leading to power outages, and compromised transportation corridors

- San Diego: Significant localized flooding is likely
- Palm Springs: Flash flooding, significant to catastrophic flooding likely; debris flows, and structure damage possible
- Southern Desert: Flash flooding and significant to catastrophic flooding likely with an entire years' worth of rain
- Southern California and Southern Nevada rainfall: 3 to 6 inches, with isolated areas up to 10 inches
- Coastal waters in San Mateo Point, Mexican Border, and San Clemente Island: Strong winds will create dangerous surf conditions, causing damage to vessels or capsize, as well as reducing visibility





Lifelines:

Safety and Security:

- Catalina Island (Los Angeles County) under voluntary evacuations impacting 3.5k residents and 1k tourists (Region IX SPOTREP 3:01 p.m. ET)
- Pre-emptive Dam releases and increased monitoring across southern California Dams

Food, Hydration, Shelter: California HCD and CalTrans working to identify potential shortfalls and sheltering options for mobile homes and homeless populations

Energy: SoCal Edison planned shutdown of reactor on Cataline Island, impacting 2,485 customers

Transportation: Ports of Los Angeles and Long Beach halted anchorages outside of the breakwater

State / Local Response:

- CA EOC at Full Activation (Flooding/Heat)
 - Governor declared a SOE for portions Southern California
- NV EOC at Partial Activation (Flooding) will transition to Full Activation 11:00 a.m. ET
- Governor activated 100 Nevada National Guardsmen

FEMA / Federal Response:

- Region IX:
 - IMAT-1 deploying to NV EOC
 - 2 LNOs deployed to CA; 1 LNO deploying to NV; Tribal LNOs activated
 - ESFs 1, 3, 6, 8, 10, 12 and DoD activated
- FEMA HQ
 - NRCC is activated, day shift only
 - National IMAT Red deployed to CA
 - National IMAT Gold is on Alert
 - FEMA Region III R-IMAT will deploying to CA
 - Staging Management Team (SMT) and Incident Support Base (ISB) teams deploying to CA
 - Disaster Survivor Assistance Strike Team (DSA) deploying to CA (IAB as of 1830 ET Aug 18)
 - MERS support deploying to DC Tracy, Temecula, and southern CA
 - Federal Staging Area (FSA) established at March Air Reserve Base (ARB) (*Region IX Hurricane Hilary SLB* Aug 18)

Wildfires – Hawaii

<u>Current Situation:</u> FEMA and federal partners continue to support the state of Hawaii in response and recovery efforts from Hawaii Wildfires. Mission priorities remain focused on Search & Rescue, fire containment, and damage assessments in the impacted area (Maui County). Congregate shelter numbers are steadily declining as survivors connect with temporary housing solutions, such as Transitional Shelter Assistance (TSA) and non-congregate shelters. County led Points of Distribution continue to provide needed goods to survivors.

Lifelines Impacts: (SLB #10 as of 3:47 a.m. ET Aug 19) Safety and Security:

- Phased re-openings for most public schools
- USAR continue to conduct secondary low searches and secondary high searches
- USCG granted safety zone exception to Maui FD; Dive Team to begin underwater search and recovery of remains from Lahaina Harbor
- 2 (+1) Burned Area Emergency Response (BAER) team members will begin work today, one additional team member will assist on Monday

Food, Hydration, and Shelter:

Congregate Shelters Open: 5 (-1); total midnight count: 40 (-80)

- ARC-managed: 3 sites; midnight count: 25 (-58)
- Independent-managed: 2 (-1) sites; midnight count: 15 (-22)
- Non-Congregate Shelters Open: 6 (+1); midnight count: 1,226
- 35 (-12) feeding locations with 21,970 meals served *Health and Medical:*
- 114 confirmed fatalities; 67 fire-related injuries

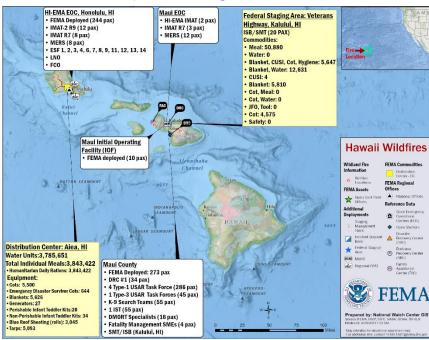
Water Systems:

 USACE delivered a total of 7 back-up generators (3 to Dept. Water Supply and 4 to water systems booster pump sites)

Energy:

- 1,905 customers remain without power in Maui
- Estimated time of power restoration: West Maui (areas that can be accessed) – Aug 20-26; central Maui (Alaluana above Olinda) – Aug 27





Maui

Food, Hydration

Communications: (Maui County)

- 19 (+2) cellular towers have been restored (91%)
- 2,194 landline/cable subscribers have been restored; 14.5k subscribers out of service in the disaster area (includes loss of equipment and internet service)
- 15 Portable cellular units in service in Maui
- Permanent fiber services repaired and restored between Kahana and Kapalua Airport area; cellular and internet services back online for residents in the area

Transportation:

- 3 Temporary Flight Restrictions (TFR) in effect for Maui County
- Access limited for Honoapi'ilani and Lahaina Bypass Roads: open to the public during the day and evening; limited to residents and first responders overnight
- USCG Safety Zone in effect

67)

State / Local Response:

HI state EOC at Full Activation / Gov declared a SOE

((A))

FEMA / Federal Response:

- FEMA-4724-DR-HI approved Aug 10
- Region IX RWC continues to monitor
 - $\circ~$ IMAT-2 with ESFs 1 through 15 and DCE deployed to HI
 - \circ $\,$ 1 LNO deployed to HI EOC (Oahu), 1 LNO in Maui $\,$
 - \circ 1 FCO in Maui, 1 in Oahu
- HQ:
 - Region VII IMAT deployed to HI
 - US&R: Blue IST, 4 NIMS Type 1 task forces, 1 NIMS Type 3 task force, 2 Mission Ready Packages - Canine Search, and 35 single resource Canine Search Teams
 - MERS personnel deployed to HI
 - Staging Management Team (SMT) and Incident Support Base (ISB) team deployed to Maui
 - Disaster Recovery Center (DRC) open
 - NWC continues to monitor in coordination with Region IX; the next update will be in the 5:00 p.m. ET FEMA National Situation Report

National Watch Center

Tropical Activity Preparations – Atlantic

Current Situation:

FEMA continues to prepare for possible response and recovery efforts focusing on FEMA Regions II, IV, and VI. The National Hurricane Center is monitoring several tropical disturbances in the Atlantic and the Gulf of Mexico that may pose a threat to US interests over the next several days.

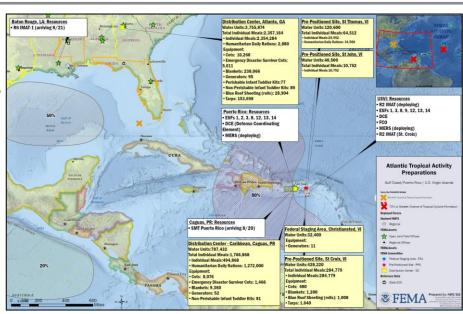
State / Local Response:

- TX EOC at Monitoring (wildfire activity)
- FL EOC Partial Activation (TC Ida)
- MS EOC Partial Activation (Severe Weather)
- AL & TN Monitoring (Severe Weather)
- LA, PR and USVI EOCs at Normal Operations; VITEMA and PREMB are monitoring for potential activation

FEMA / Federal Response:

- Region II
 - RWC at Enhanced Watch (Invest 99L)
 - RRCC will activated at Level III with ESFs 1, 2, 3, 8, 12, 13, 14 and DCE
 - Response and Recovery Augments deploying to PR and USVI
 - IMAT deployed to St. Croix with ESFs 1, 3, 8, 9, 12, 13, 14 and DCE
 - Collateral IMAT deployed to St. Thomas with ESFs 1, 2, 3, 8, 12, 13, 14 and DCE
 - LNOs deploying upon activation of EOCs
 - FCOs identified for PR and USVI
 - LNO deployed to NRCC



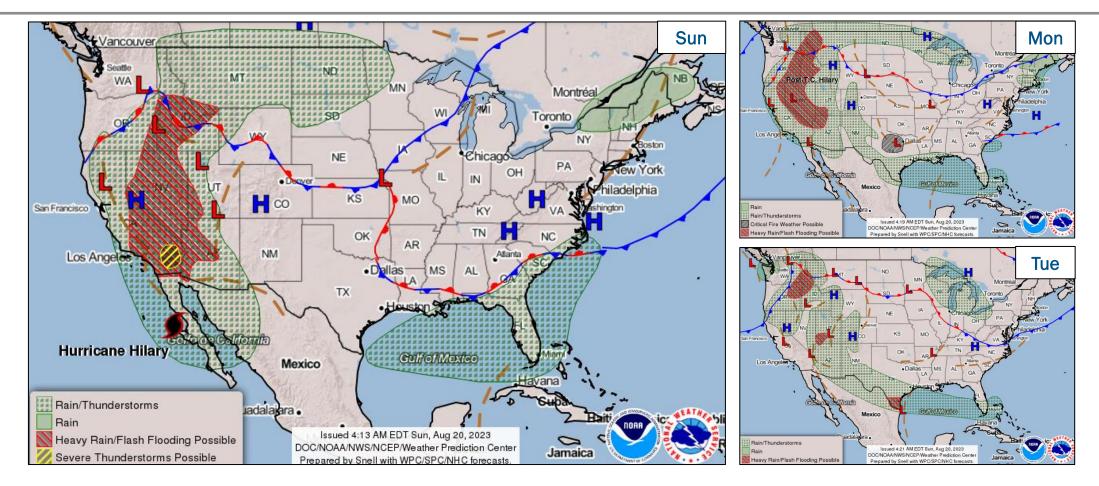


FEMA / Federal Response:

- Region IV
 - Monitoring potential tropical weather threats will further assess situation today
 - o RRCC, DIVS, and IGA rostered
- Region VI

- RRCC rostered
- IMAT-1 will deploy to Baton Rouge, LA on Aug 21;
 IMAT-2 will deploy to Austin, TX on Aug 21
- FEMA HQ
 - NRCC activated (day shift)
 - $\circ~$ Staging Management Team (SMT) deploying to PR ~
 - Disaster Survivor Assistance (DSA) placed on Alert
 - MERS support deploying to USVI and PR

National Weather Forecast





National Watch Center

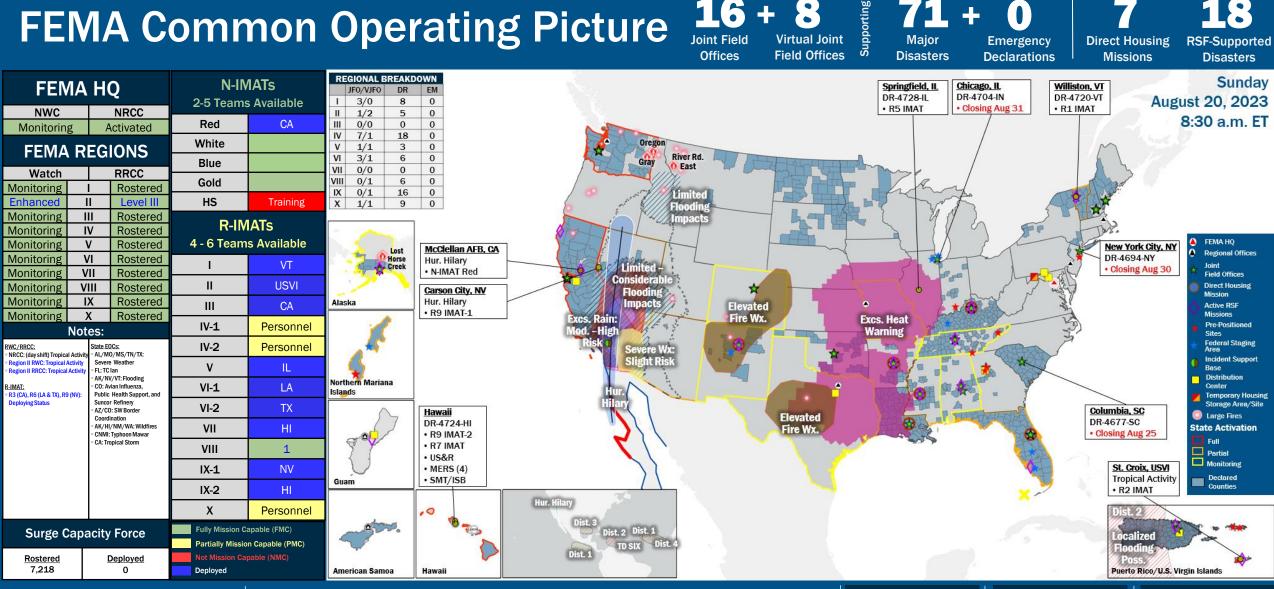
Wildfire Summary

Fire Name		Acres	Percent	Evenuetions	Structures (Homes / Other)			Fatalities /	
(Co., ST)	FMAG #	Burned	Contained	Evacuations	Threatened	Damaged	Destroyed	Injuries	
Lost Horse Creek (Fairbanks North Star	5473-FM-AK	9,505	23% (+2)	M: Lifted	Н: О	Н: О	Н: О	0/2	
Borough, AK)	5475-1 W-AN	9,303		V: 0	0: 0	0: 0	O: 0	0/2	
River Road East Fire		11.051		M: 416	H: 200	Н: О	Н: О	0 / 0	
(Sanders County, MT)	(Sanders County, MT) XXXX-FM-MT	11,951	0%	V: 0	0: 65	0: 0	O:	0/0	
Gray Fire		0.500		M: 1,000	H: 850	Н: О	H: 185	1 / 0	
(Spokane County, WA)	5479-FM-WA	9,506	0%	V: 0	0:	0: 0	0: 0	1/0	
Oregon Fire		0.210		M: 4,000	H: 1,000	Н: О	H: 70	0 / 0	
(Spokane, WA)	5480-FM-WA	8,312	0%	V: 0	0:182	0: 0	0: 0	0/0	

(Evacuations: M = Mandatory / V = Voluntary; Structures: H = Homes and Mixed Commercial/Residential / O = Non-residential Commercial/Other Minor Structures)



FEMA Common Operating Picture



IM Workforce

13.575 Assigned 4,270 (-216) Unavailable 6,548 (+72) Deployed

20% (+1) / 2.757 (+144) Available

IM Cadre Availability

16 Cadres ≤ 25% Availability

16 +

Joint Field

8

Virtual Joint

Major

MEDC

36

0

5

3

Emergency

Direct Housing

RSF-Supported

Deployed

le

Civil Rights: 10% (14/141); Disability Integration: 9% (5/56); Disaster Survivor Assistance: 19% (229/1,179); External Affairs: 13% (67/501); Environmental Planning and Historic Preservation: 17% (138/810); Field Leadership: 10% (14/135); Hazard Mitigation: 17% (210/1,251); Human Resources: 13% (22/170); Interagency Recovery Coordination: 22% (65/294); Information Technology: 23% (147/642); Logistics: 14% (211/1,515); Operations: 12% (42/345); Public Assistance: 7% (143/2,177); Planning: 8% (39/463); Safety: 3% (2/80); Security: 12% (17/139)

	υσαπ	
≥ 66%	≥ 66%	
6 Assigned	28 Assigned	48 Assigne
Unavailable	1 Unavailable	8 Unavaila
(+2) Deployed	5 Deployed	37 (23 (FCOR
1 (-2) Available	22 Available	3 Availab

Joint Preliminary Damage Assessments

Region	State /	Incident	IA	Number o	Start – End	
Location		Incident	PA	Requested	Complete	Start – Enu
	CT		IA	0	0	N/A
	CI	Jul 9-10	PA	PA 1 0 8,	8/9 - TBD	
	NH	Flooding	IA	0	0	N/A
		Jun 17 and continuing	PA	10	0	7/24 – TBD
	VT	Flooding	IA	0	0	N/A
	VT	Aug 3-8	PA	2	0	8/21 - TBD
	III PA	Flooding	IA	2	2	8/2 - 8/10
		Jul 15-16	PA	2	0	8/2 - TBD
	Severe Weather, Heavy Rainfall, and Heat Events		IA	0	0	N/A
IV	KY	Jul 18-21	PA	5	5 5 (+1) 8/17 - 8/	8/17 - <mark>8/1</mark> 8
IV		Severe Storms and Tornado Aug 7	IA	1	0	8/22 – TBD
	TN		PA	11	0	8/22 - TBD
V		IL Severe Storms and Flash Flooding Jun 29 – Jul 2	IA	1	1	7/24 - 7/28
V			PA	14	0	7/24 – TBD



Joint Preliminary Damage Assessments

Decien	State /	Incident	IA	Number o	Ctort End	
Region Location	Incident	PA	Requested	Complete	Start – End	
	мо	Severe Storms and Flooding		0	0	N/A
VII	MO	Jul 29 and continuing	PA	31	0	8/15 - TBD
VII	KC	Severe Storms and Flooding	IA	0	0	N/A
	KS Jun 27 and continuing	PA	31	0	TBD	
v		Glacier Outburst Flooding Juneau		1	0	8/23 - TBD
^	AK	Aug 4-6	PA	1	0	8/23 - TBD



Declaration Requests in Process – 13

State / Tribe / Territory – Incident Description	Туре	IA	PA	HM	Requested
MI – Flooding	DR		Х	Х	Jun 15
OH – Train Derailment	DR	Х	Х	Х	Jul 3
CO – Severe Storms, Tornadoes, and Flooding	DR		Х	Х	Jul 27
NH – Severe Storms, and Flooding	DR		Х	Х	Jul 28
PA – Severe Storms, Straight-line Winds, and Flooding	DR	Х	Х	Х	Jul 31
AK – Flooding	DR	Х	Х	Х	Aug 1
WY – Flooding	DR	Х	Х	Х	Aug 1
IA – Flooding	DR		Х	Х	Aug 3
Burns Paiute Tribe – Severe Storms, Flooding, Landslides, and Mudslides	DR		Х	Х	Aug 10
UT – Flooding	DR		Х	Х	Aug 11
ME – Severe Storms and Flooding (Jun 26)	DR		Х	Х	Aug 16
ME – Severe Storms and Flooding (Jun 29)	DR		Х	Х	Aug 16
KY – Severe Storms, Flooding, Straight-line Winds, and tornadoes	DR	Х			Aug 18





Helping people before, during, and after disasters.



Scan to subscribe to this briefing.